





GARY OE N QUADRANGLE INDIANA - LAKE COUNTY 7.5-MINUTE SERIES





Produced by the United States Geological Survey North American Datum of 1983 (NAD83) World Geodetic System of 1984 (WGS84). Projection and 1 000-meter grid:Universal Transverse Mercator, Zone 16T This map is not a legal document. Boundaries may be generalized for this map scale. Private lands within government reservations may not be shown. Obtain permission before entering private lands.

 Imagery.......NAIP, June 2020 - June 2020

 Roads.......NAIP, June 2020 - June 2020

 Roads.......Naional U.S. Census Bureau, 2016

 Names......GNIS, 1979 - 2021

 Hydrography......GNIS, 1979 - 2021

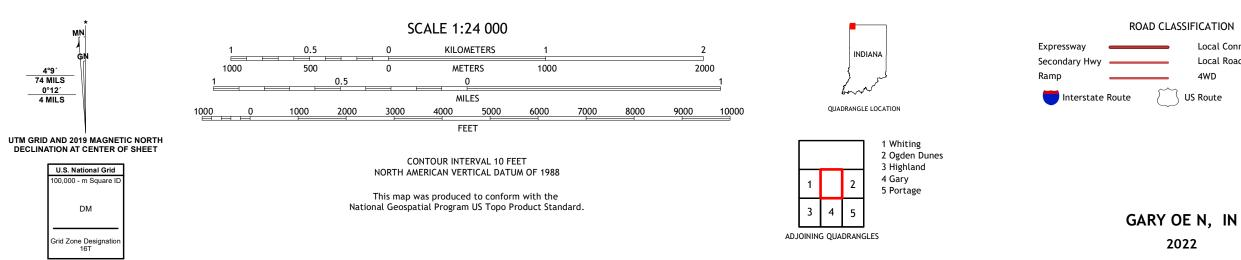
 Hydrography......National Hydrography Dataset, 2004 - 2022

 Contours......National Elevation Dataset, 2016

 Boundaries......Multiple sources; see metadata file 2019 - 2021

 Public Land Survey System........BLM, 2020

 Wetlands........FWS National Wetlands Inventory Not Available



Local Connector

State Route

Local Road

4WD