


National

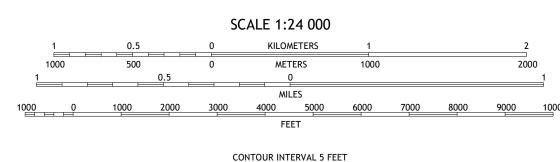
Wetlands



DM

DL

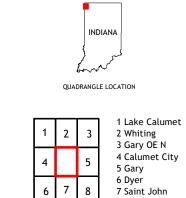
Grid Zone Designati 16T



NORTH AMERICAN VERTICAL DATUM OF 1988

This map was produced to conform with the

National Geospatial Program US Topo Product Standard.



ADJOINING QUADRANGLES

8 Crown Point



2022