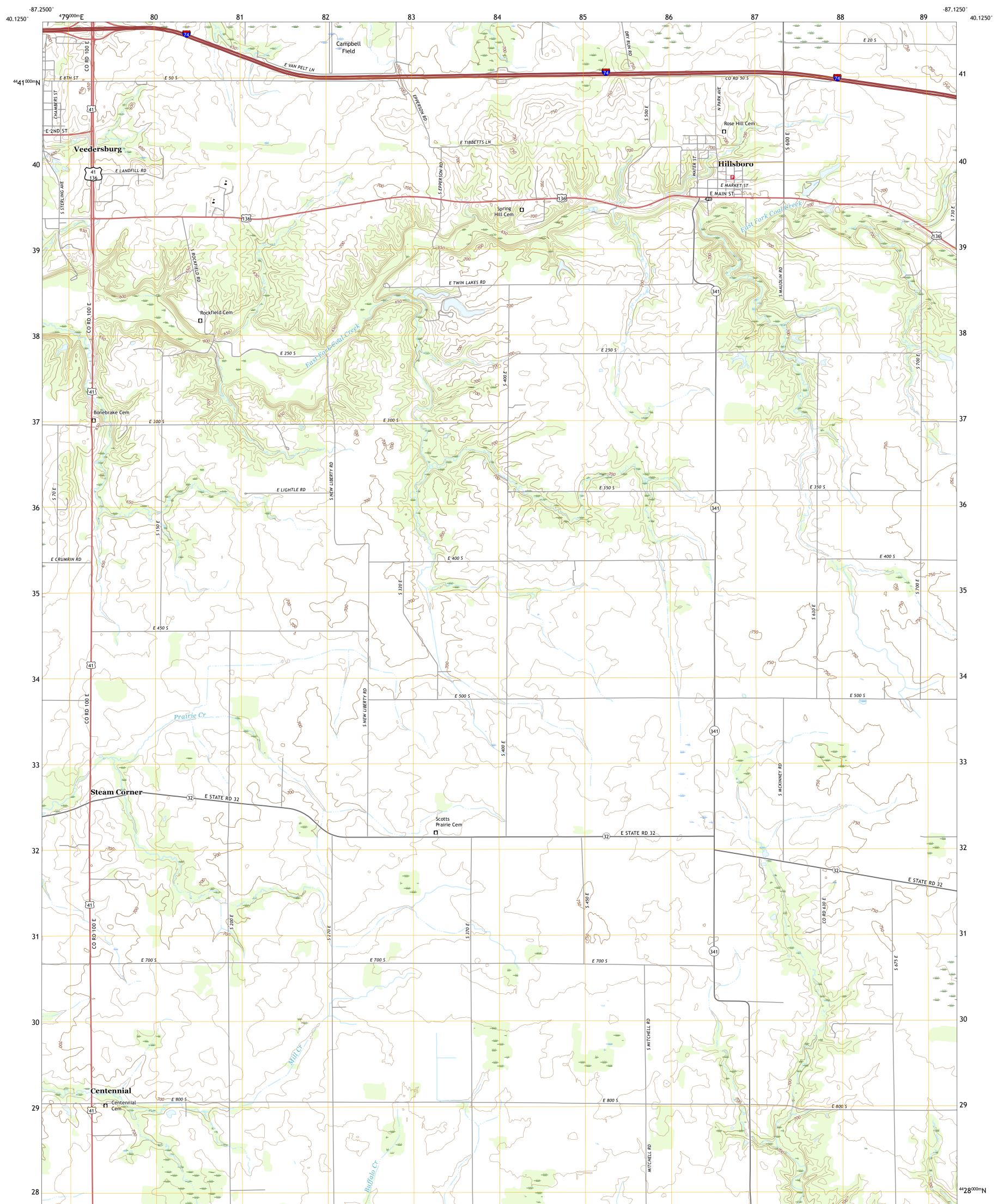



The National Map US Topo

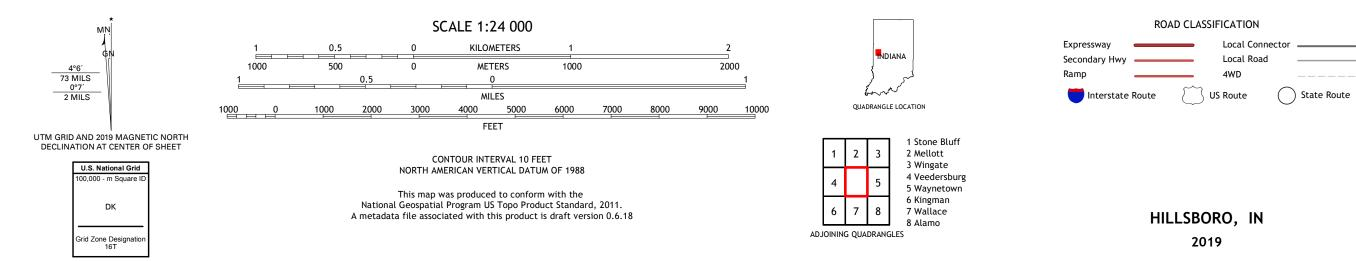






Produced by the United States Geological Survey North American Datum of 1983 (NAD83) World Geodetic System of 1984 (WGS84). Projection and 1 000-meter grid:Universal Transverse Mercator, Zone 16T\16S This map is not a legal document. Boundaries may be generalized for this map scale. Private lands within government reservations may not be shown. Obtain permission before entering private lands.

Imagery......NAIP, July 2016 - October 2016Roads......NAIP, July 2016 - October 2019Names......GNIS, 1979 - 2019Hydrography.....National Hydrography Dataset, 2007 - 2019Contours.....National Elevation Dataset, 2016Boundaries....Multiple sources; see metadata file 2017 - 2018Public Land Survey System......BLM, 2018Wetlands.....FWS National Wetlands Inventory 1980



NSN. 7 6 4 3 0 1 6 3 6 6 1 9 4 NGA REF NO. US GS X 2 4 K 2 0 4 8 9