


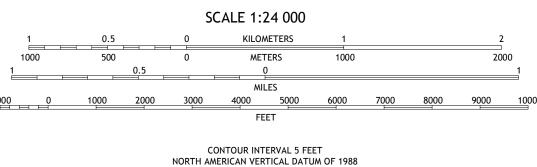
National

Wetlands

Produced by the United States Geological Survey



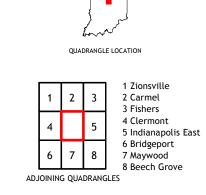
Grid Zone Designati 16S



This map was produced to conform with the

National Geospatial Program US Topo Product Standard, 2011.

A metadata file associated with this product is draft version 0.6.18



ROAD CLASSIFICATION

US Route

Secondary Hwy

Interstate Route

Local Road

4WD