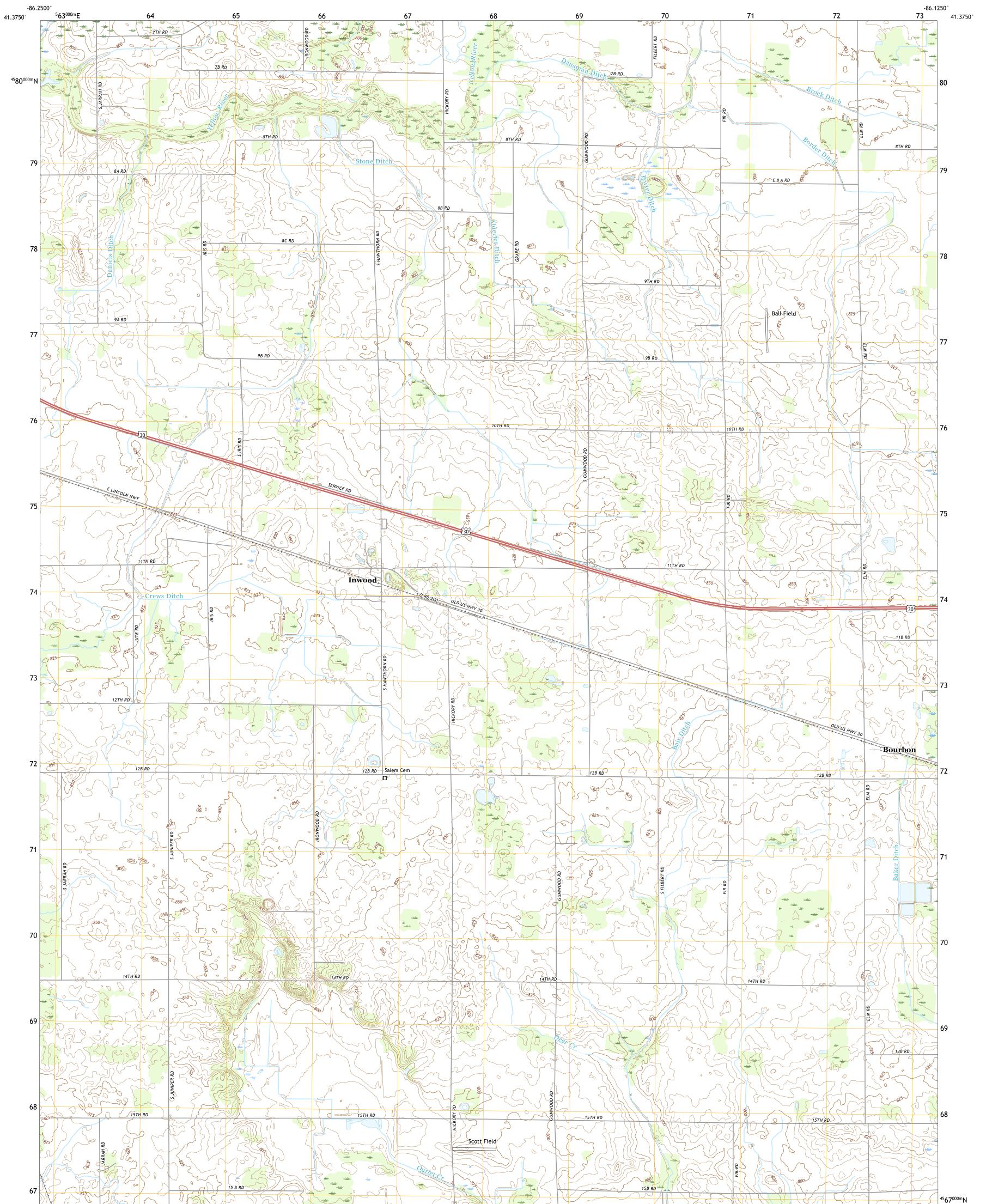
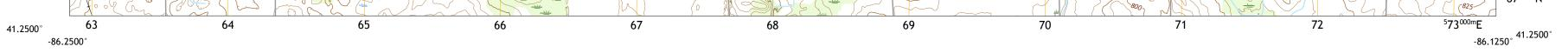


## U.S. DEPARTMENT OF THE INTERIOR U.S. GEOLOGICAL SURVEY



INWOOD QUADRANGLE INDIANA - MARSHALL COUNTY 7.5-MINUTE SERIES





Produced by the United States Geological Survey North American Datum of 1983 (NAD83) World Geodetic System of 1984 (WGS84). Projection and 1 000-meter grid:Universal Transverse Mercator, Zone 16T This map is not a legal document. Boundaries may be generalized for this map scale. Private lands within government reservations may not be shown. Obtain permission before entering private lands.

Imagery..... Roads..... Names..... ......NAIP, June 2016 - October 2016 U.S. Census Bureau, 2016 ......GNIS, 1979 - 2018 .... 

 Names......GNN, 1979 - 2018

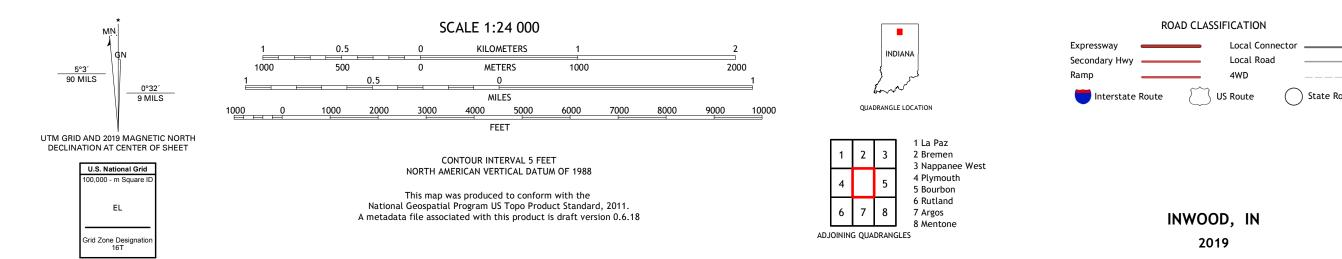
 Hydrography.....National Hydrography Dataset, 2003 - 2018

 Contours.....National Elevation Dataset, 2014

 Boundaries.....Multiple sources; see metadata file 2017 - 2018

 Public Land Survey System......BLM, 2018

 Wetlands......FWS National Wetlands Inventory 1980





\_\_\_\_

State Route