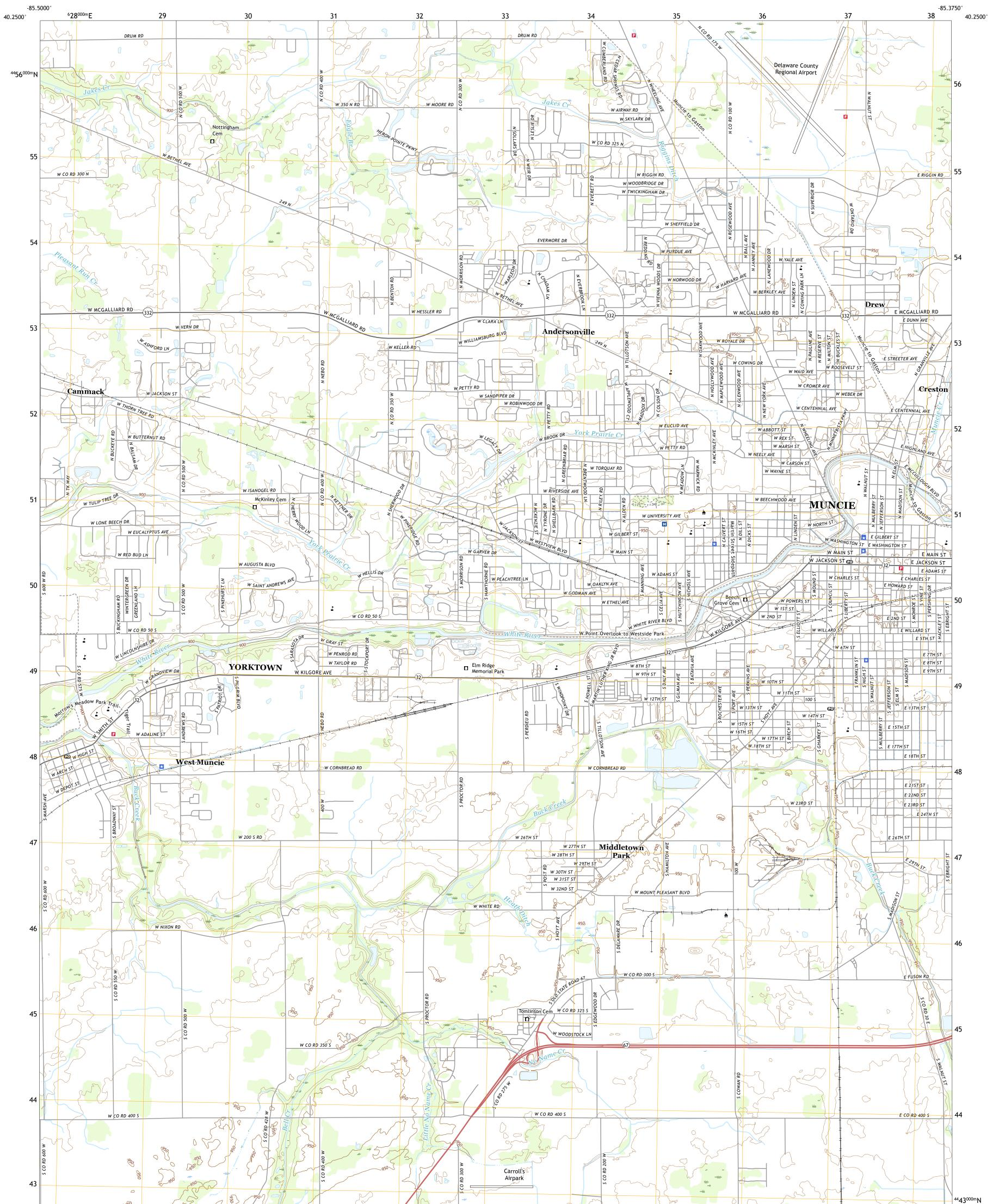
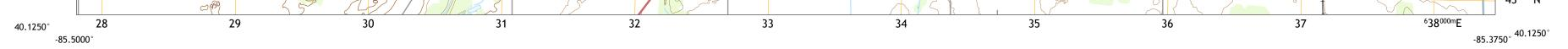


## U.S. DEPARTMENT OF THE INTERIOR U.S. GEOLOGICAL SURVEY



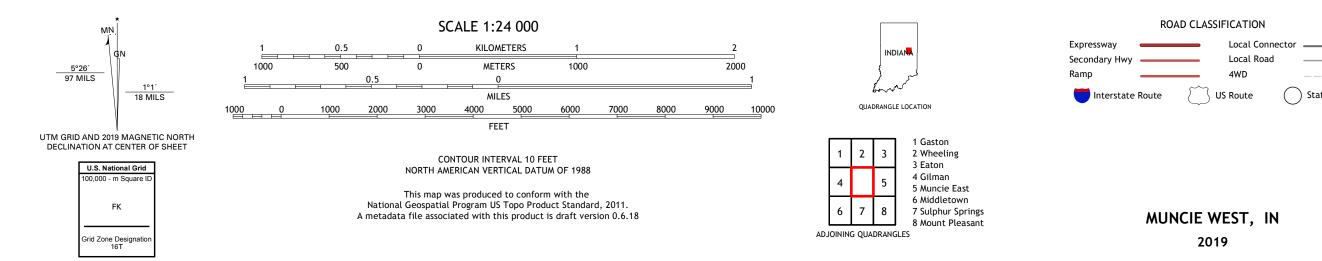
MUNCIE WEST QUADRANGLE INDIANA - DELAWARE COUNTY 7.5-MINUTE SERIES





Produced by the United States Geological Survey North American Datum of 1983 (NAD83) World Geodetic System of 1984 (WGS84). Projection and 1 000-meter grid: Universal Transverse Mercator, Zone 16T This map is not a legal document. Boundaries may be generalized for this map scale. Private lands within government reservations may not be shown. Obtain permission before entering private lands.

Imagery... Roads..... ...NAIP, June 2016 - October 2016 U.S. Census Bureau, 2016 - 2019 ......GNIS, 1979 - 2018 Names.... Public Land Survey System..... Wetlands.....FWS Natio Wetlands National Inventory 1980



State Route