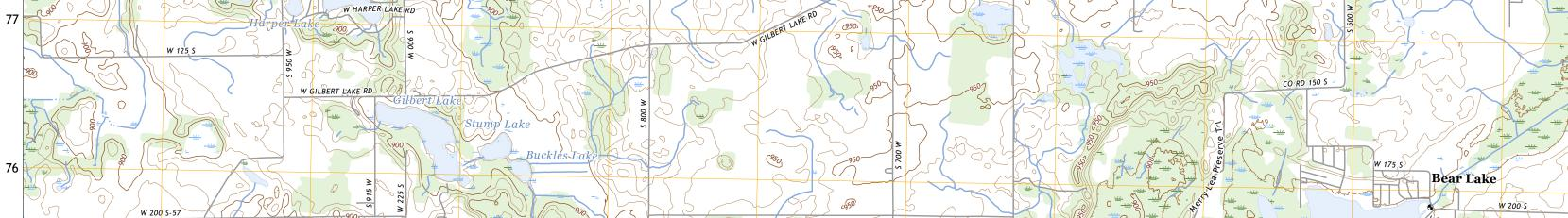


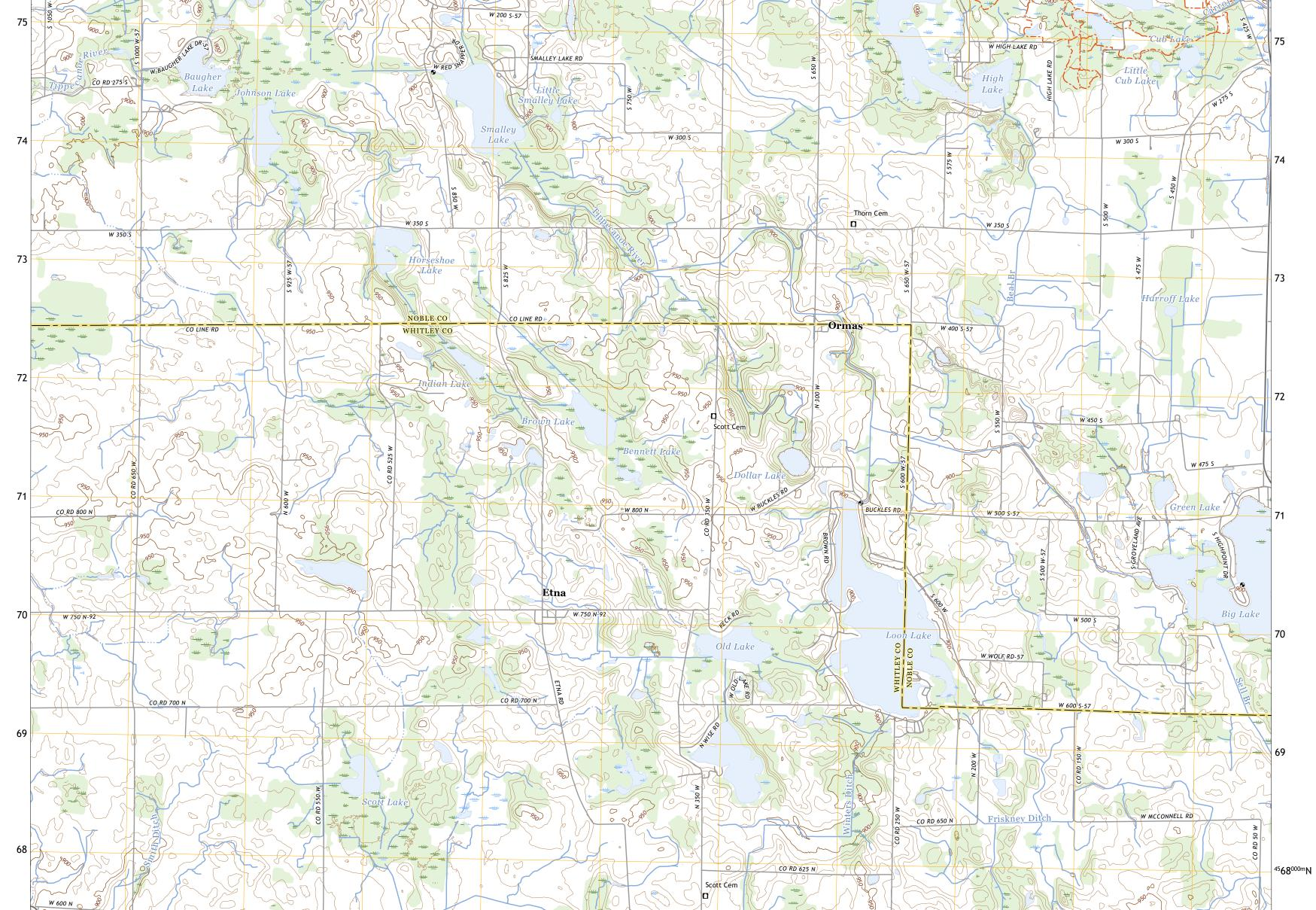
(200

6



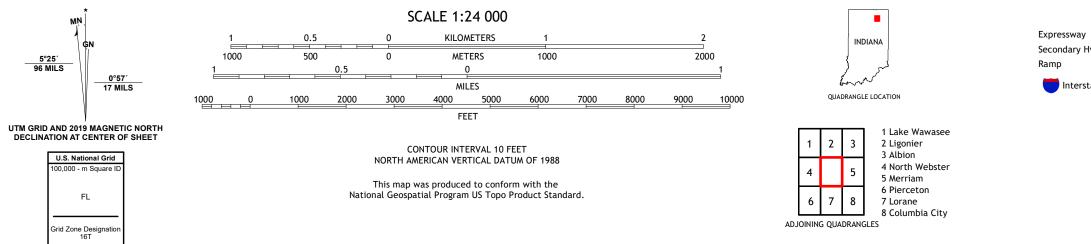
W 100 S

W 200 5 W 200 5 W 200 5 Bear Lake Metz Lake





Produced by the United States Geological Survey North American Datum of 1983 (NAD83) World Geodetic System of 1984 (WGS84). Projection and 1 000-meter grid:Universal Transverse Mercator, Zone 16T This map is not a legal document. Boundaries may be generalized for this map scale. Private lands within government reservations may not be shown. Obtain permission before entering private lands.



 Expressway
 Local Connector

 Secondary Hwy
 Local Road

 Ramp
 4WD

 Interstate Route
 US Route
 State Route

ORMAS, IN

2022

W 100

77

76

