

4WD


State Route

US Route

National

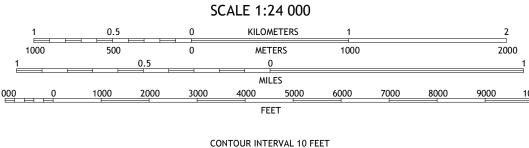
Wetlands

Public Land Survey System..... Wetlands......FWS Nation



EJ

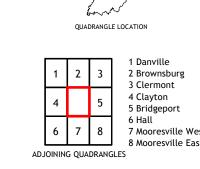
Grid Zone Designation



NORTH AMERICAN VERTICAL DATUM OF 1988

This map was produced to conform with the National Geospatial Program US Topo Product Standard, 2011.

A metadata file associated with this product is draft version 0.6.18



Ramp

Interstate Route