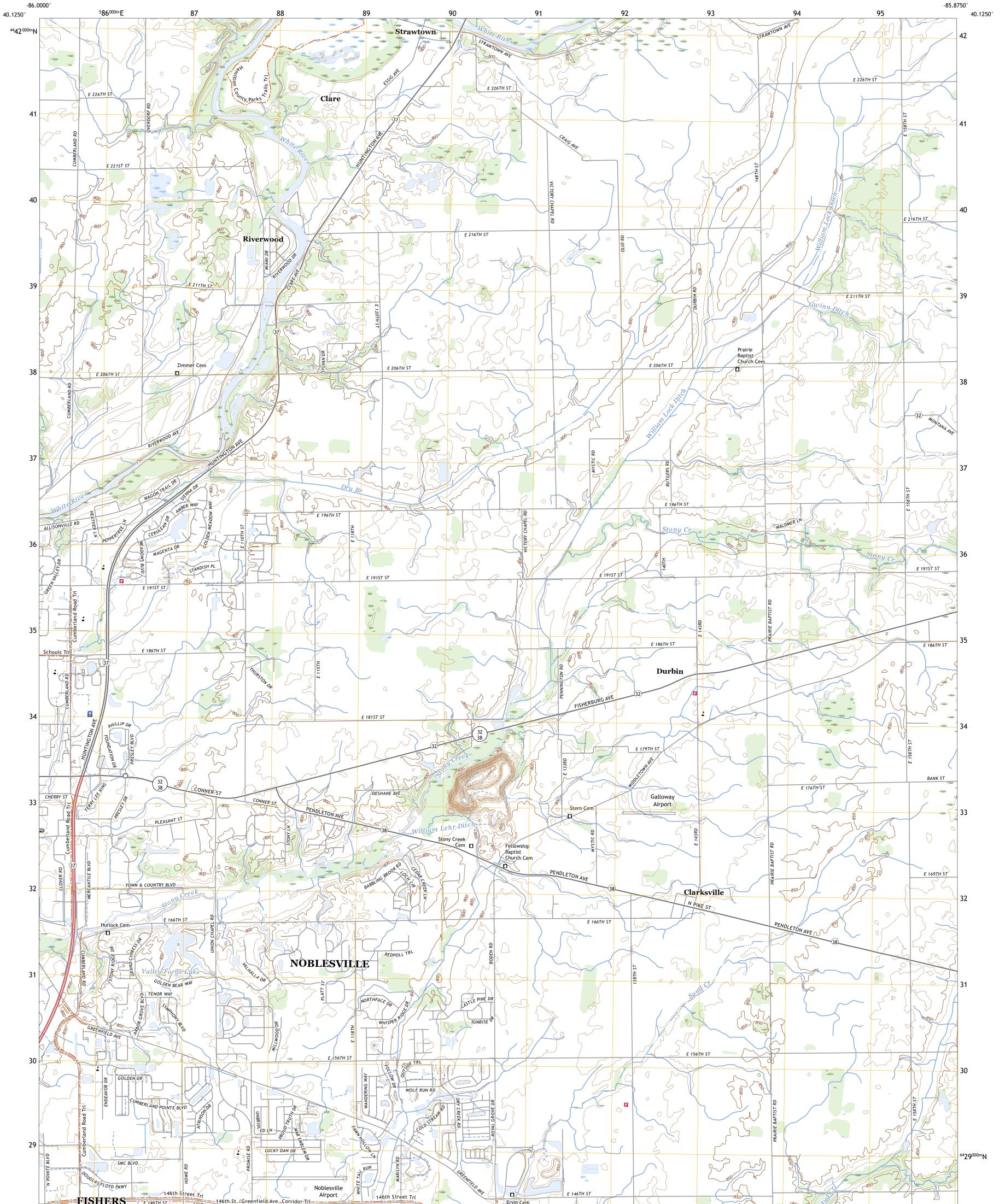


U.S. DEPARTMENT OF THE INTERIOR U.S. GEOLOGICAL SURVEY



RIVERWOOD QUADRANGLE INDIANA - HAMILTON COUNTY 7.5-MINUTE SERIES





Produced by the United States Geological Survey North American Datum of 1983 (NAD83) World Geodetic System of 1984 (WGS84). Projection and 1 000-meter grid:Universal Transverse Mercator, Zone 16T\16S This map is not a legal document. Boundaries may be generalized for this map scale. Private lands within government reservations may not be shown. Obtain permission before entering private lands.

 Imagery......NAIP, June 2020 - June 2020

 Roads......NAIP, June 2020 - June 2020

 Roads......U.S. Census Bureau, 2016 - 2016

 Names.......GNIS, 1979 - 2022

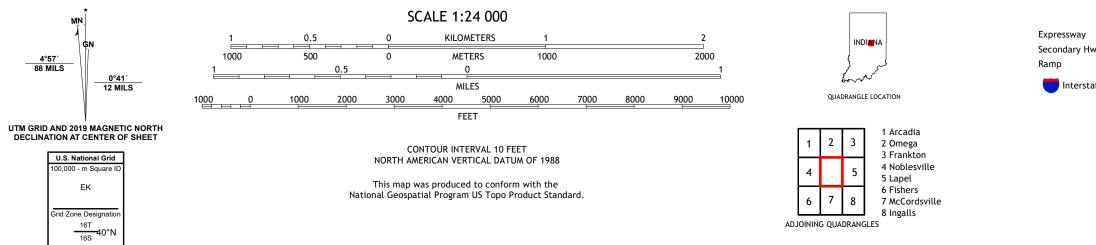
 Hydrography.....National Hydrography Dataset, 2003 - 2018


 Contours......National Elevation Dataset, Not Available

 Boundaries.....Multiple sources; see metadata file 2019 - 2021

 Public Land Survey System.......BLM, 2020

 Wetlands......FWS
 National Wetlands





RIVERWOOD, IN

2022

