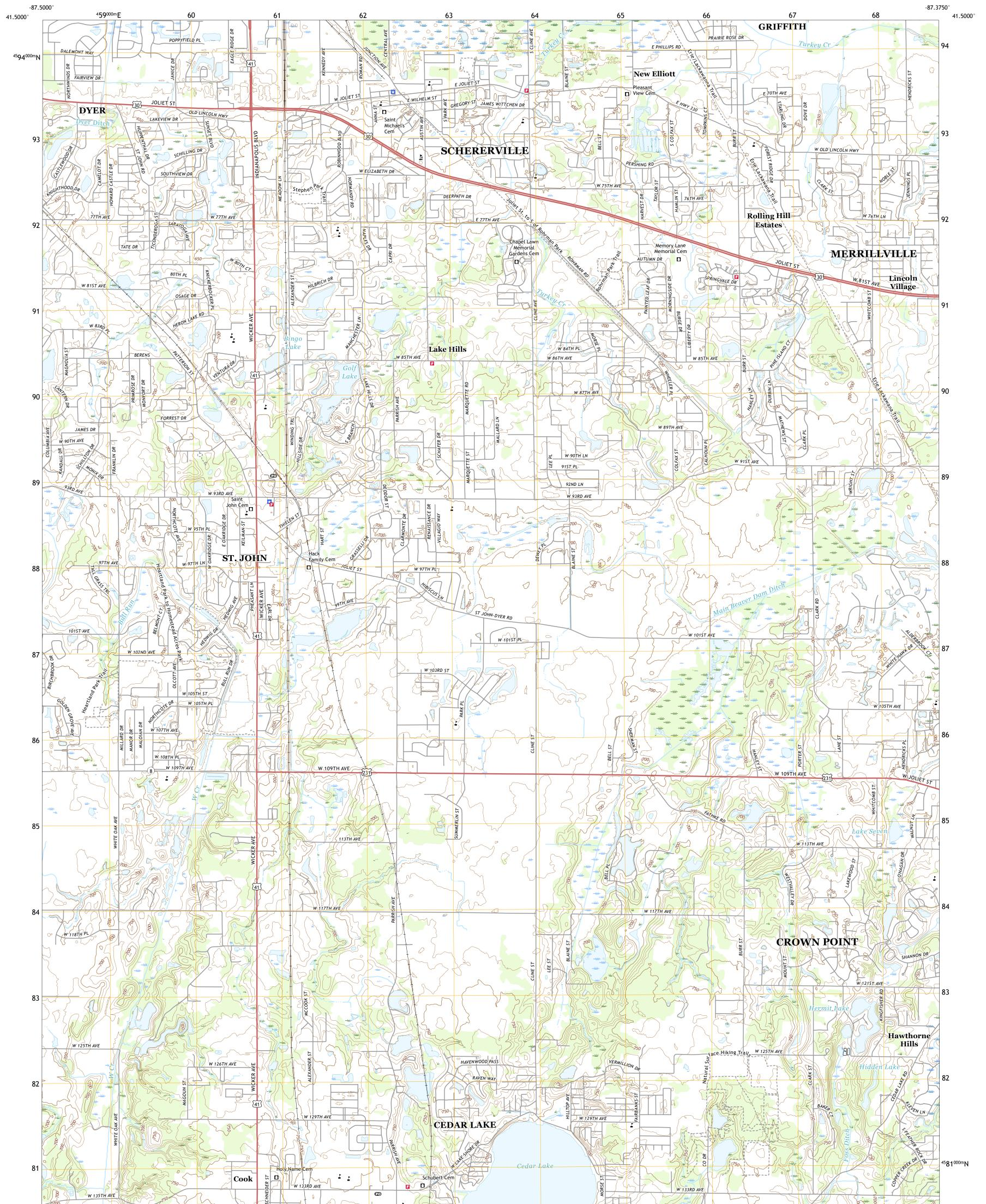
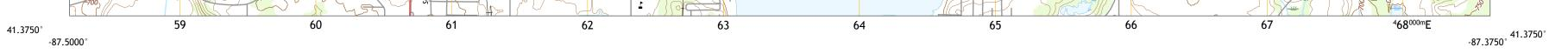


U.S. DEPARTMENT OF THE INTERIOR U.S. GEOLOGICAL SURVEY



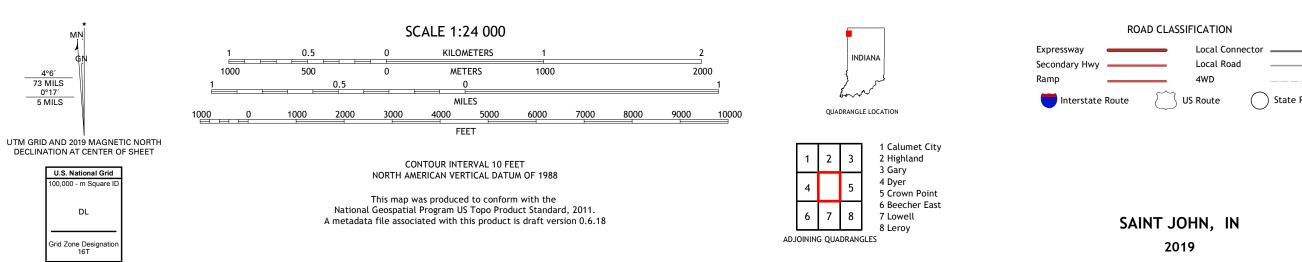
SAINT JOHN QUADRANGLE INDIANA - LAKE COUNTY 7.5-MINUTE SERIES





Produced by the United States Geological Survey North American Datum of 1983 (NAD83) World Geodetic System of 1984 (WGS84). Projection and 1 000-meter grid: Universal Transverse Mercator, Zone 16T This map is not a legal document. Boundaries may be generalized for this map scale. Private lands within government reservations may not be shown. Obtain permission before entering private lands.

......NAIP, September 2016 - September 2017 U.S. Census Bureau, 2016 - 2019GNIS, 1979 - 2019 Imagery.... Roads..... Names..... 2019 2018 2016 2018 2018 Hydrography..... ...National Hydrography Dataset, 2003 1980



State Route