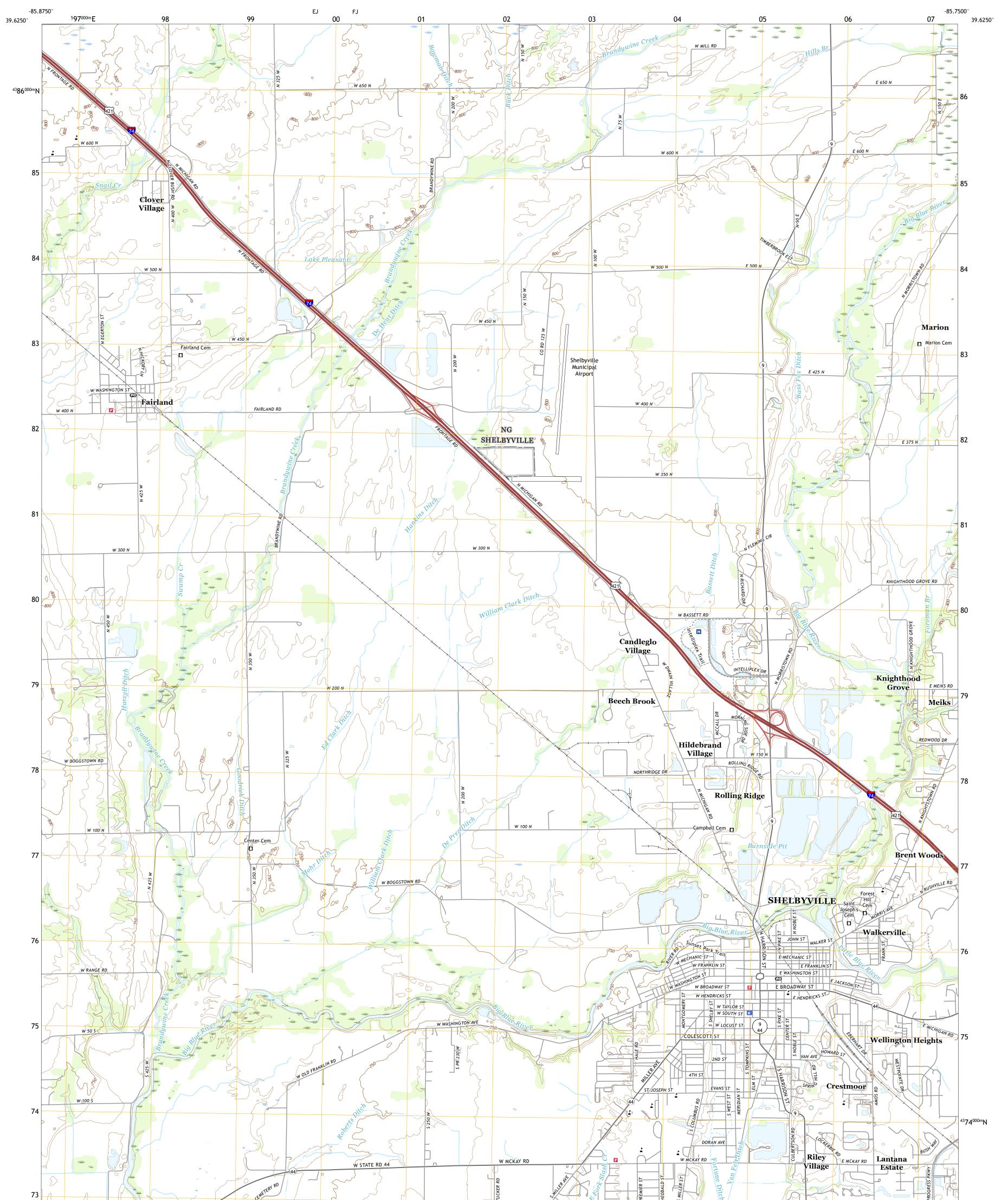



## U.S. DEPARTMENT OF THE INTERIOR U.S. GEOLOGICAL SURVEY



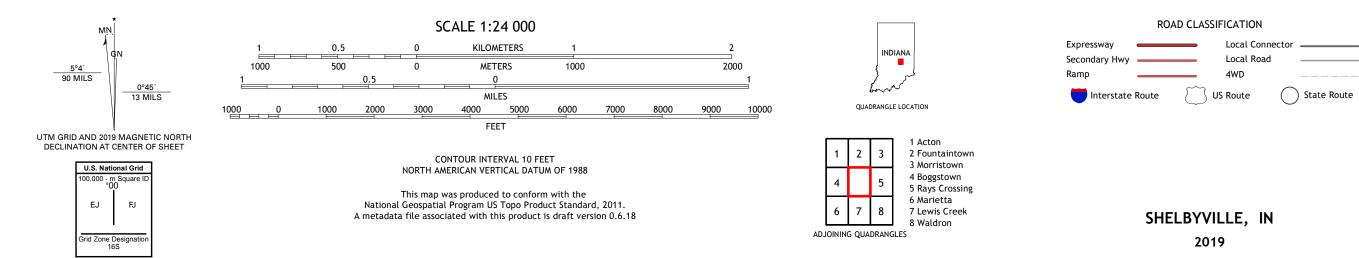
SHELBYVILLE QUADRANGLE INDIANA - SHELBY COUNTY 7.5-MINUTE SERIES





Produced by the United States Geological Survey North American Datum of 1983 (NAD83) World Geodetic System of 1984 (WGS84). Projection and 1 000-meter grid:Universal Transverse Mercator, Zone 165 This map is not a legal document. Boundaries may be generalized for this map scale. Private lands within government reservations may not be shown. Obtain permission before entering private lands.

Imagery......NAIP, July 2016 - October 2016Roads......NAIP, July 2016 - October 2019Names.......GNIS, 1979 - 2018Hydrography.....National Hydrography Dataset, 2003 - 2018Contours.....National Hydrography Dataset, 2016Boundaries......Multiple sources; see metadata file 2017 - 2018Public Land Survey System......BLM, 2018Wetlands.....FWS National Wetlands Inventory 1980



## NSN. 7 6 4 3 0 1 6 3 6 6 4 8 0 NGA REF NO. US GS X 2 4 K 4 0 9 4 1