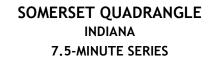
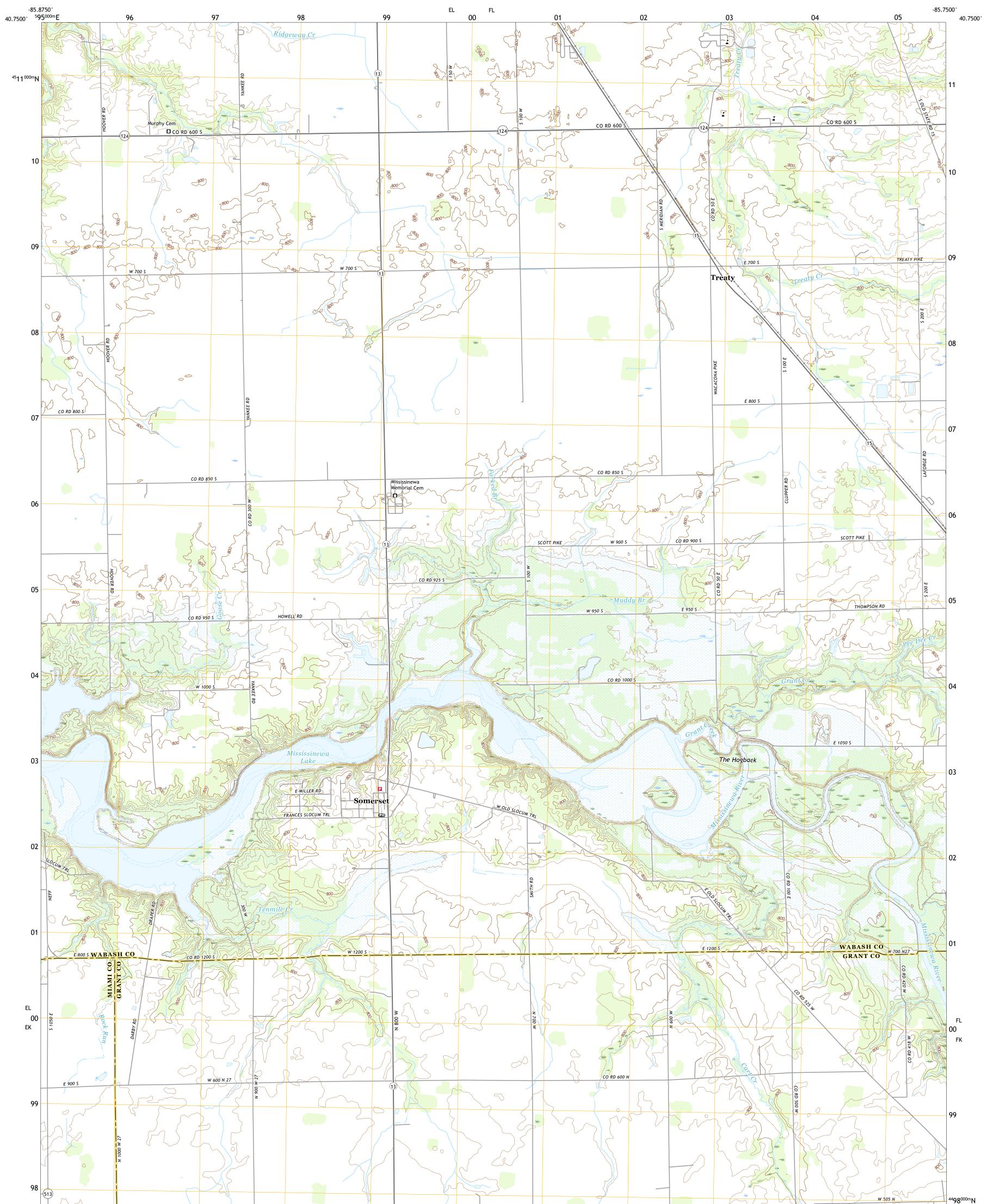


U.S. DEPARTMENT OF THE INTERIOR U.S. GEOLOGICAL SURVEY



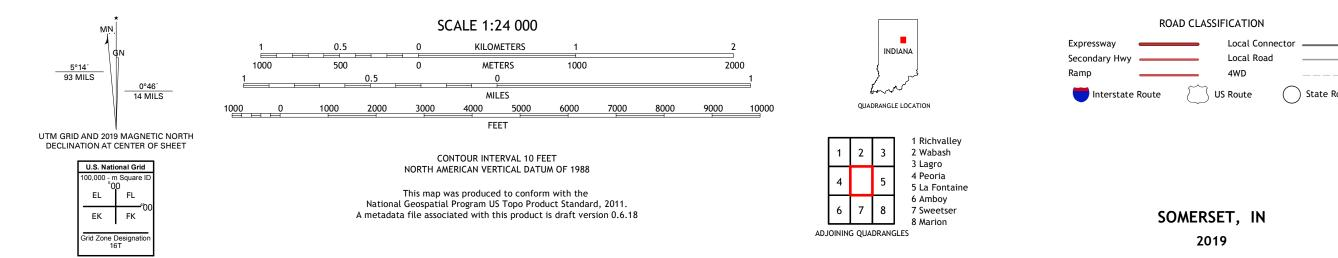






Produced by the United States Geological Survey North American Datum of 1983 (NAD83) World Geodetic System of 1984 (WGS84). Projection and 1 000-meter grid:Universal Transverse Mercator, Zone 16T This map is not a legal document. Boundaries may be generalized for this map scale. Private lands within government reservations may not be shown. Obtain permission before entering private lands.

Imagery.... Roads..... Names.....NAIP, June 2016 - October 2016 U.S. Census Bureau, 2016 - 2019GNIS, 1979 - 2019 HydrographyGNIS, 1979 - 2019HydrographyDataset, 2002 - 2019ContoursNational Hydrography Dataset, 2004 - 2016BoundariesMultiple sources; see metadata file 2017 - 2018PublicLandSystemBLM, 2018WetlandsInventory 1980



NSN. 7643016366487 NGA REF NO. US GS X 24 K 4 2053

State Route