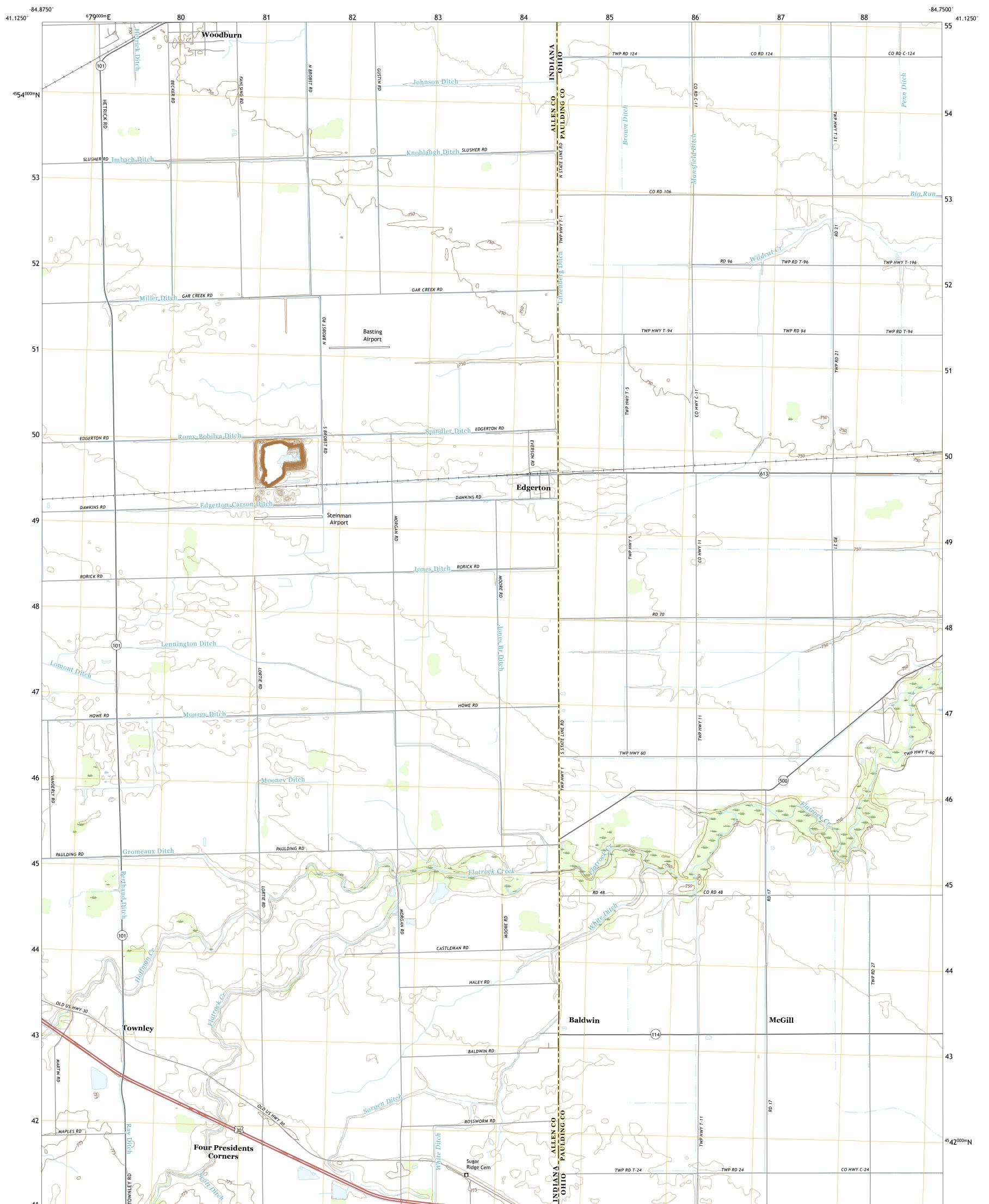
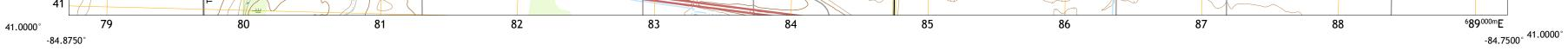




WOODBURN SOUTH QUADRANGLE INDIANA - OHIO 7.5-MINUTE SERIES





Produced by the United States Geological Survey North American Datum of 1983 (NAD83) World Geodetic System of 1984 (WGS84). Projection and 1 000-meter grid:Universal Transverse Mercator, Zone 16T This map is not a legal document. Boundaries may be generalized for this map scale. Private lands within government reservations may not be shown. Obtain permission before entering private lands.

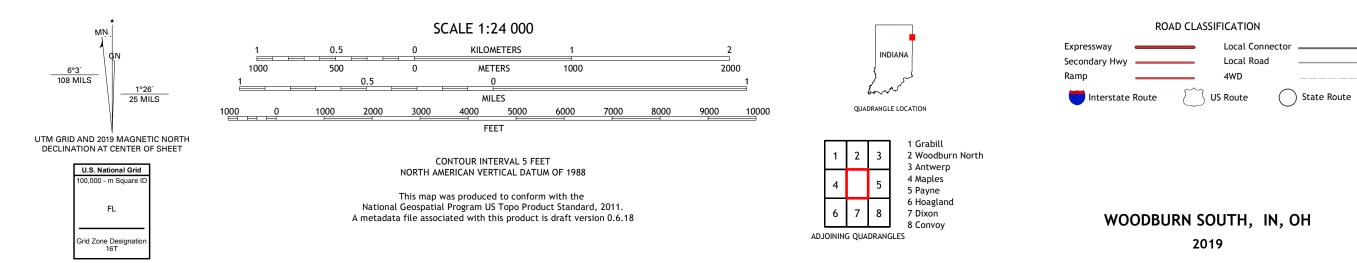
Imagery.... Roads..... Names.....NAIP, June 2015 - October 2016U.S. Census Bureau, 2016 - 2019GNIS, 1979 - 2016

 National
 Hydrography
 Dataset, 2003
 2018

 Contours
 National
 Elevation
 Dataset, 2003
 2016

 Boundaries
 Multiple
 sources; see
 metadata
 file
 2017
 2018

 Public
 Land
 Survey
 System
 BLM, 2015
 2018



NSN. 7 6 4 3 0 1 6 3 6 6 5 7 6 NGA REF NO. US GS X 2 4 K 4 9 7 4 3