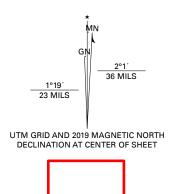
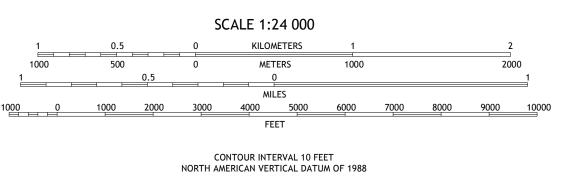
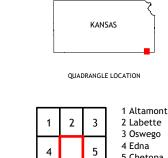


Produced by the United States Geological Survey





This map was produced to conform with the National Geospatial Program US Topo Product Standard, 2011. A metadata file associated with this product is draft version 0.6.18



ROAD CLASSIFICATION

US Route

4WD

Secondary Hwy -

Interstate Route

Ramp