


This map is not a legal document. Boundaries may be

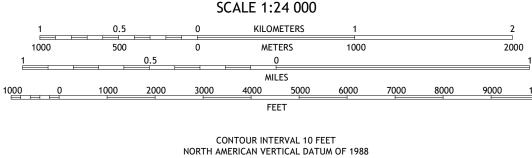
entering private lands.

generalized for this map scale. Private lands within government reservations may not be shown. Obtain permission before

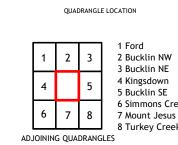


MG

Grid Zone Designation



This map was produced to conform with the National Geospatial Program US Topo Product Standard.



KANSAS

Secondary Hwy -

Interstate Route

Ramp

Local Road

State Route

4WD

US Route