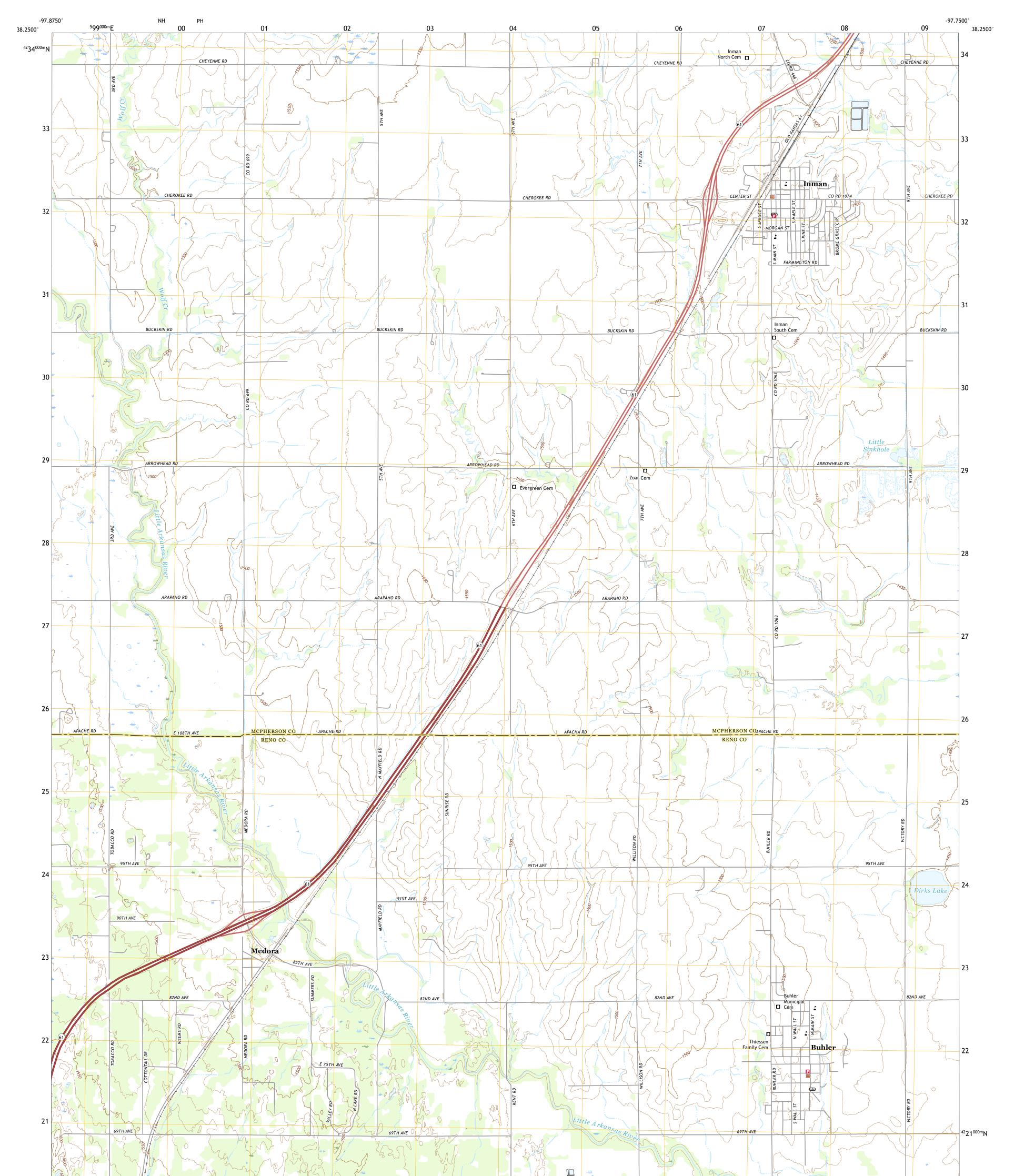



## U.S. DEPARTMENT OF THE INTERIOR U.S. GEOLOGICAL SURVEY



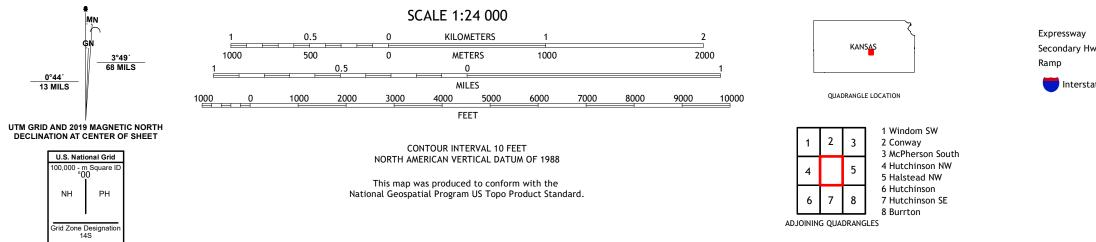
BUHLER QUADRANGLE KANSAS 7.5-MINUTE SERIES





Produced by the United States Geological Survey North American Datum of 1983 (NAD83) World Geodetic System of 1984 (WGS84). Projection and 1 000-meter grid:Universal Transverse Mercator, Zone 145 This map is not a legal document. Boundaries may be generalized for this map scale. Private lands within government reservations may not be shown. Obtain permission before entering private lands.

ImageryNAIP, July 2017 - September 2017RoadsU.S. Census Bureau, 2015 - 2018NamesGNIS, 1978 - 2021HydrographyNational Hydrography Dataset, 2006 - 2018ContoursNational Elevation Dataset, 2016BoundariesMultiple sources; see metadata file 2019 - 2021Public Land Survey SystemBLM, 2018WetlandsInventory1985





BUHLER, KS

2022

