


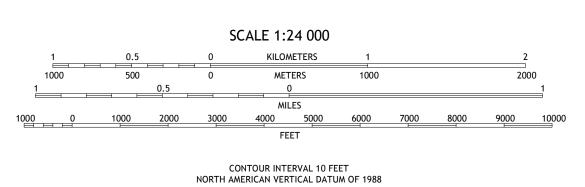
39.3750°

-97.2500°



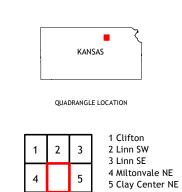
PJ

Grid Zone Designatio 14S



This map was produced to conform with the National Geospatial Program US Topo Product Standard, 2011. A metadata file associated with this product is draft version 0.6.18

18TH RD



7 8 6 Idana 7 Clay Center SW 8 Clay Center SE

ADJOINING QUADRANGLES



FREDERICK ST

Clay Center
CRAWFORD ST

661 000mE