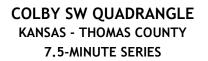
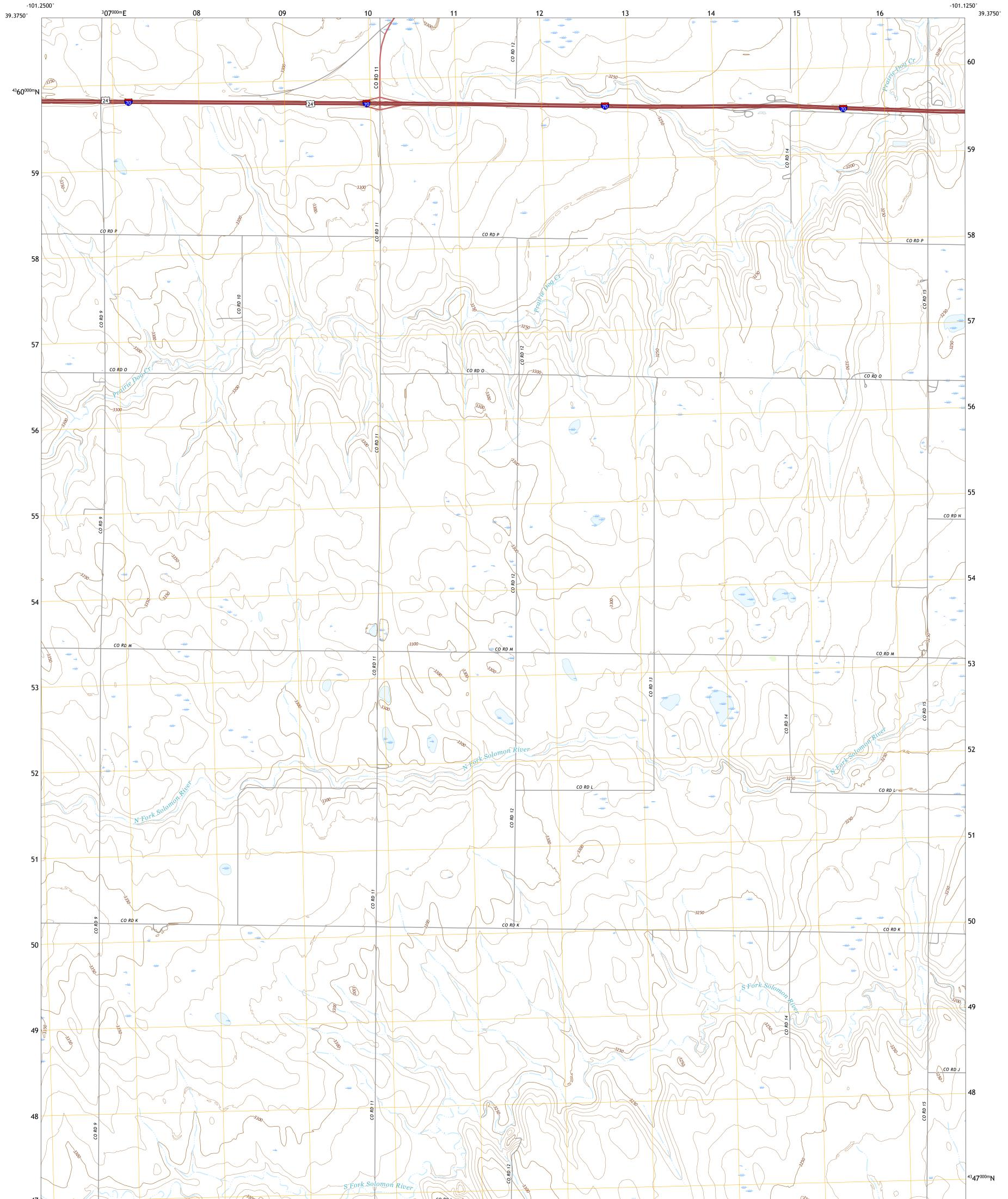


U.S. DEPARTMENT OF THE INTERIOR U.S. GEOLOGICAL SURVEY



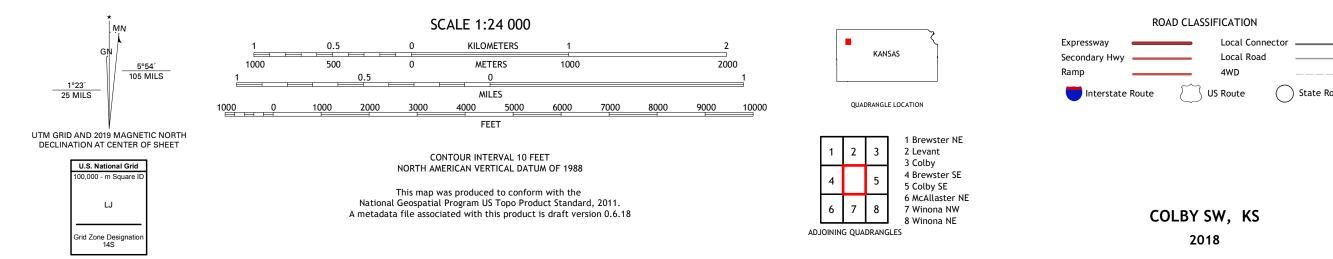






Produced by the United States Geological Survey North American Datum of 1983 (NAD83) World Geodetic System of 1984 (WGS84). Projection and 1 000-meter grid:Universal Transverse Mercator, Zone 14S This map is not a legal document. Boundaries may be generalized for this map scale. Private lands within government reservations may not be shown. Obtain permission before entering private lands.

Imagery.... Roads..... Names.....NAIP, August 2017 - September 2017 U.S. Census Bureau, 2018GNIS, Not Available



NSN. 7643016366833 NGA REF NO. US GS X 24 K 9490

State Route