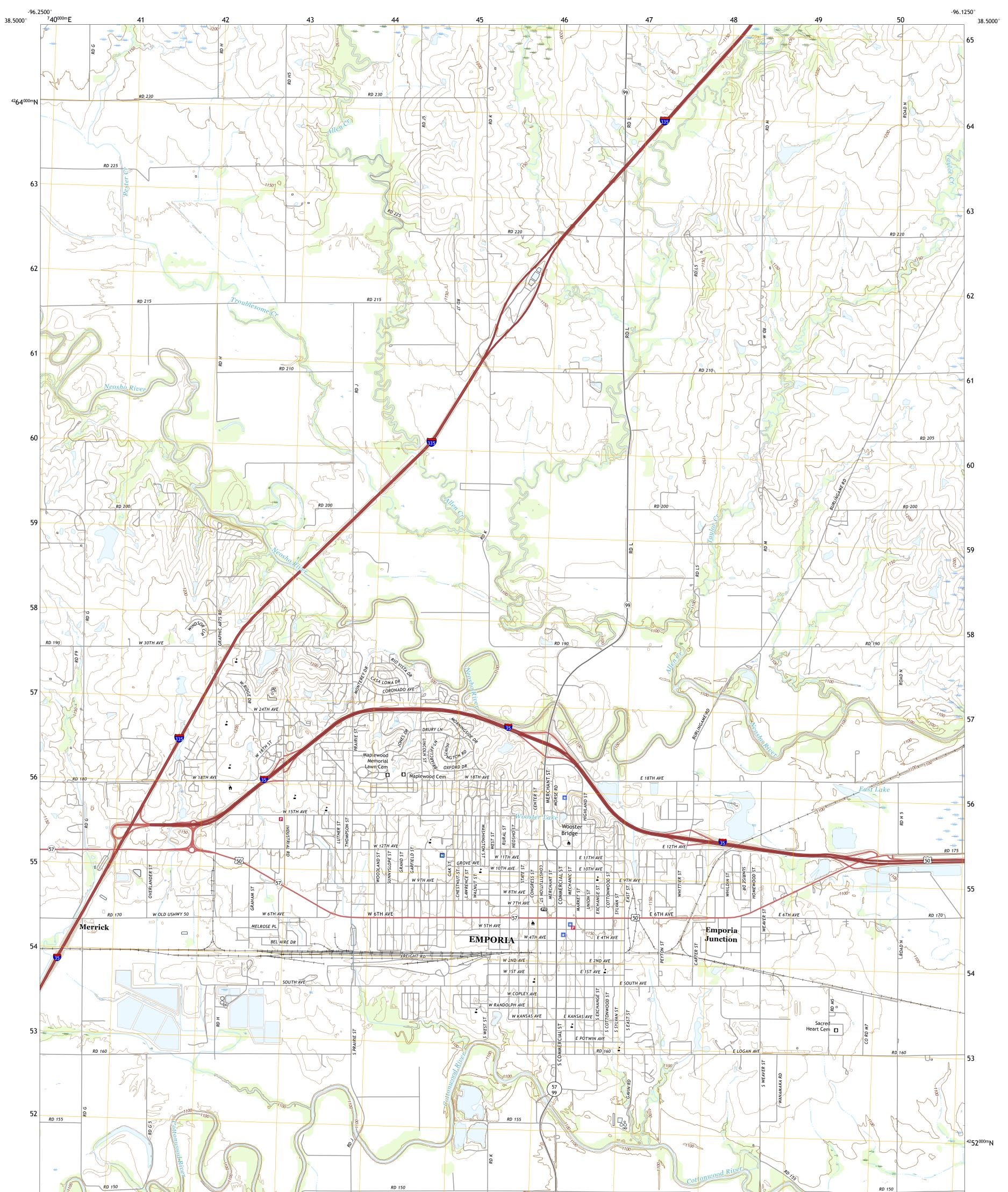



U.S. DEPARTMENT OF THE INTERIOR U.S. GEOLOGICAL SURVEY



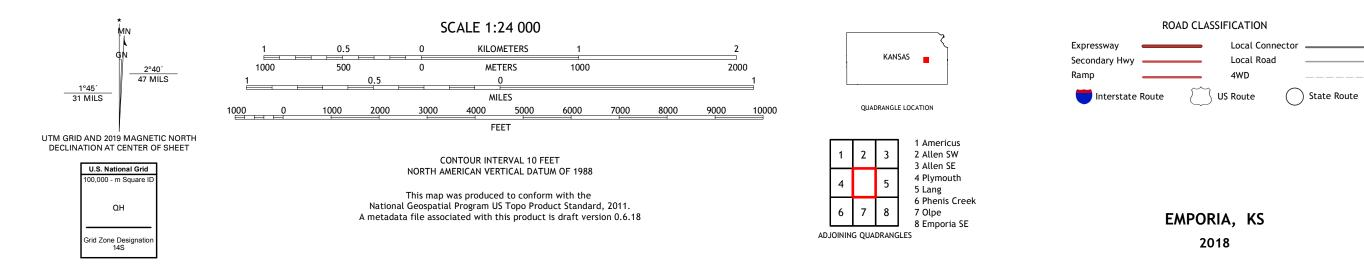
EMPORIA QUADRANGLE KANSAS - LYON COUNTY 7.5-MINUTE SERIES





Produced by the United States Geological Survey North American Datum of 1983 (NAD83) World Geodetic System of 1984 (WGS84). Projection and 1 000-meter grid: Universal Transverse Mercator, Zone 14S This map is not a legal document. Boundaries may be generalized for this map scale. Private lands within government reservations may not be shown. Obtain permission before entering private lands.

Imagery.... Roads..... ...NAIP, July 2017 - September 2017 Hydrography.......National Hydrography Dataset, 2018 Contours......National Hydrography Dataset, 2001 - 2018 Contours......Multiple sources; see metadata file 2016 - 2017 Public Land Survey System......BLM, 2016 Wetlands......BLM, 2016



NSN. 7643016366963 NGA REF NO. USGSX24K14348
