
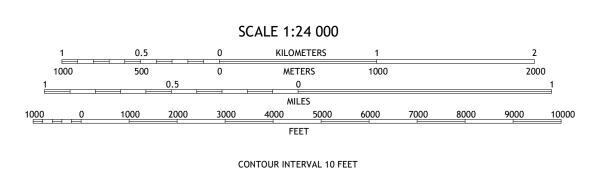


-96.2500°



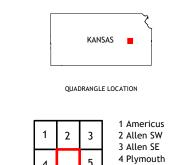
QH

Grid Zone Designati 14S



NORTH AMERICAN VERTICAL DATUM OF 1988

This map was produced to conform with the National Geospatial Program US Topo Product Standard.



ADJOINING QUADRANGLES

5 Lang 6 Phenis Creek 7 Olpe

8 Emporia SE

