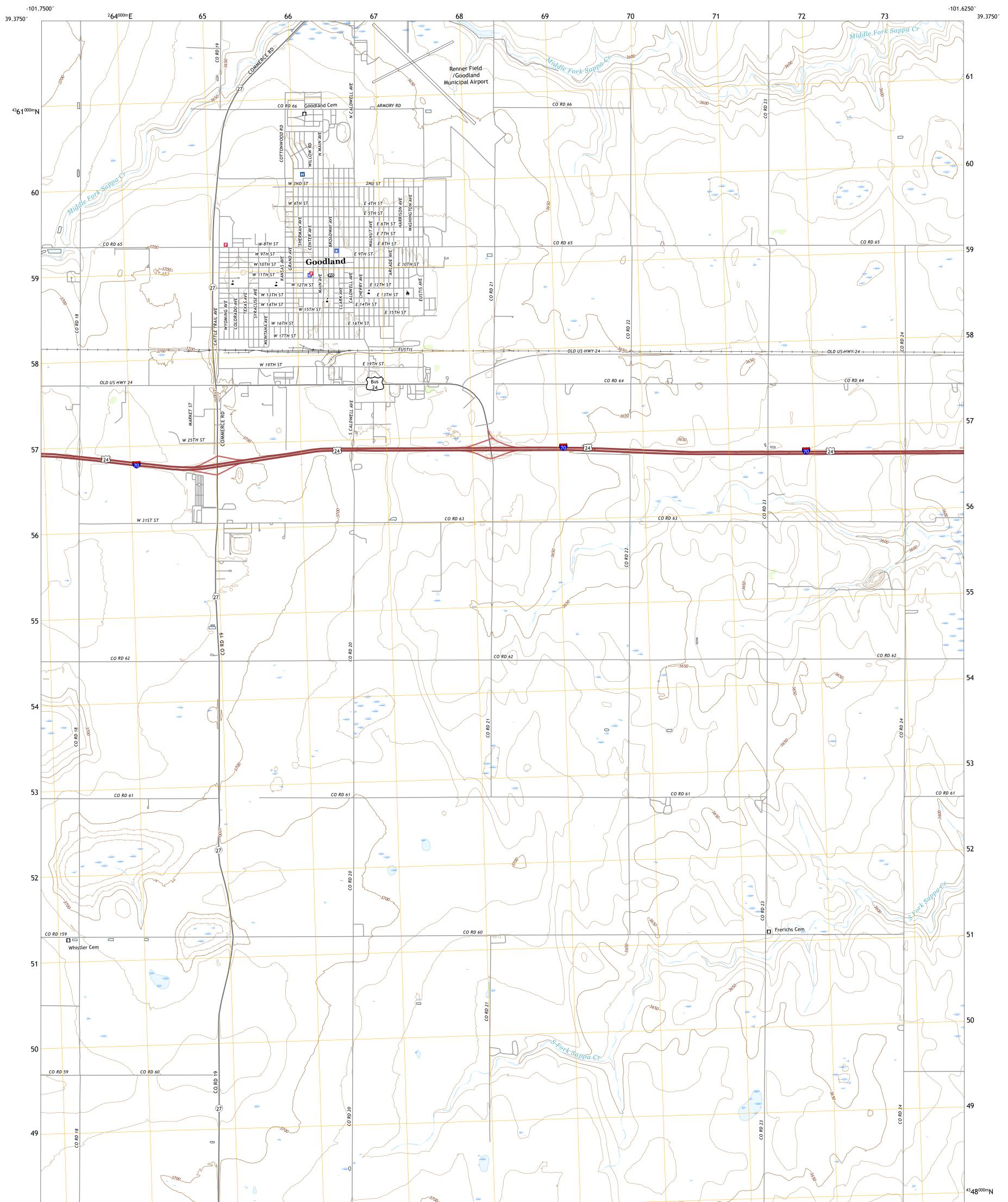
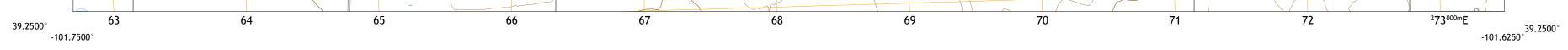


U.S. DEPARTMENT OF THE INTERIOR U.S. GEOLOGICAL SURVEY



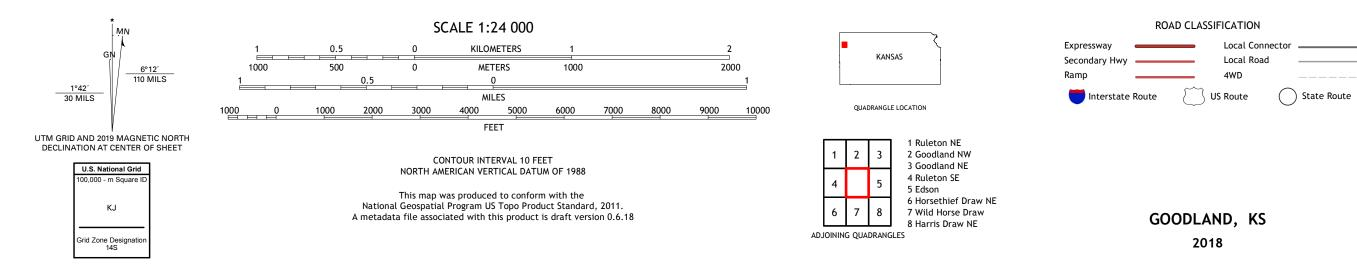
GOODLAND QUADRANGLE KANSAS - SHERMAN COUNTY 7.5-MINUTE SERIES





Produced by the United States Geological Survey North American Datum of 1983 (NAD83) World Geodetic System of 1984 (WGS84). Projection and 1 000-meter grid: Universal Transverse Mercator, Zone 14S This map is not a legal document. Boundaries may be generalized for this map scale. Private lands within government reservations may not be shown. Obtain permission before entering private lands.

......NAIP, August 2017 - September 2017 U.S. Census Bureau, 2018GNIS, 1978 - 2018 Imagery.... Roads..... Names.... Hydrography..... Contours...... Boundaries..... Public Land Survey System..... Wetlands......FWS Natio National Wetlands Wetlands..... Inventory 1985



NSN. 7643016367050 NGA REF NO. US GS X 24 K 1 7 7 10