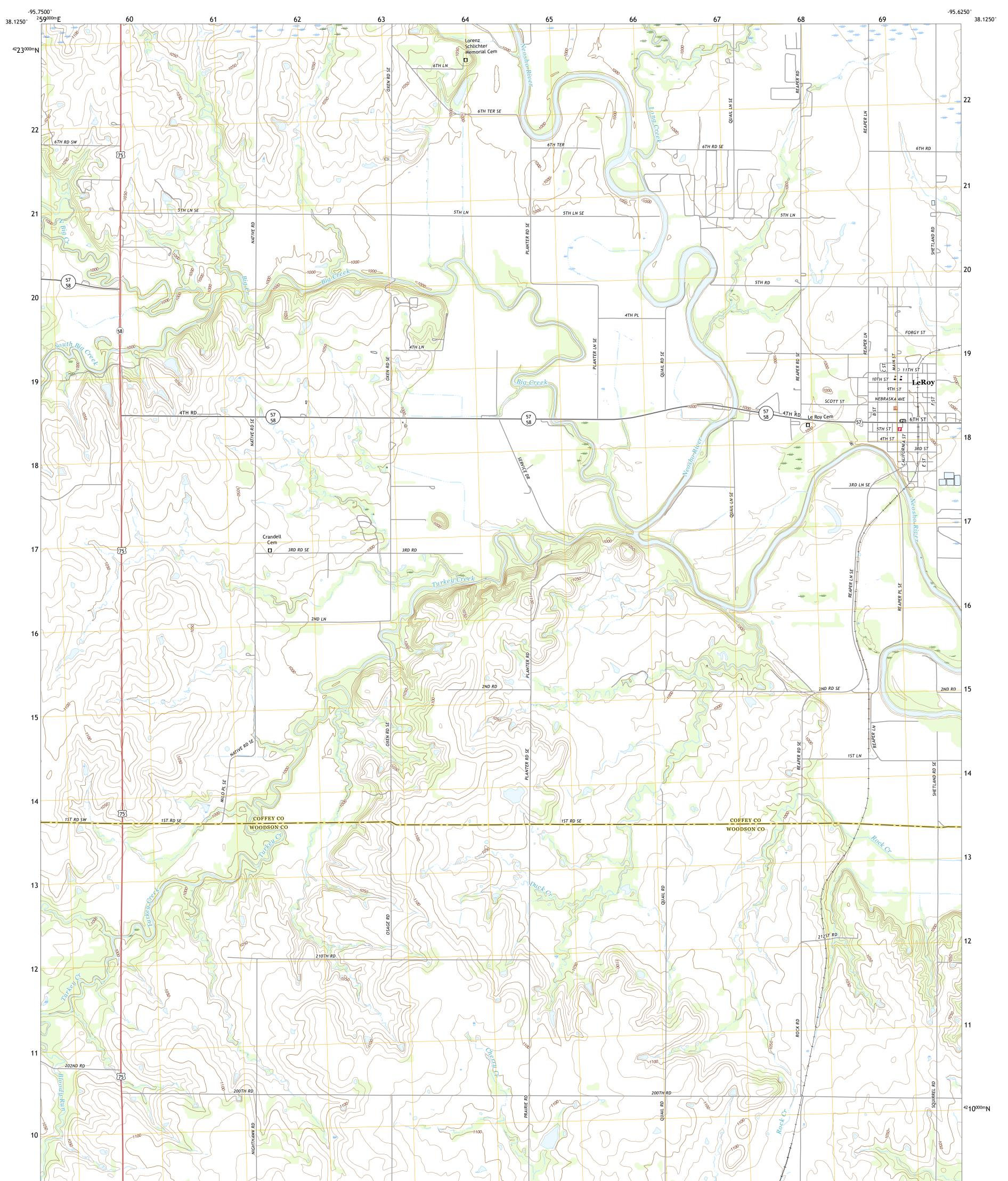
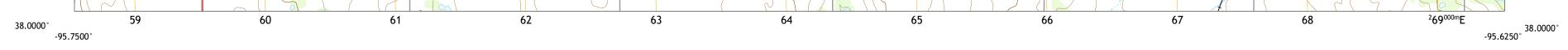




LE ROY QUADRANGLE KANSAS 7.5-MINUTE SERIES





Produced by the United States Geological Survey North American Datum of 1983 (NAD83) World Geodetic System of 1984 (WGS84). Projection and 1 000-meter grid:Universal Transverse Mercator, Zone 155 This map is not a legal document. Boundaries may be generalized for this map scale. Private lands within government reservations may not be shown. Obtain permission before entering private lands.

Imagery..... Roads..... Names.....NAIP, July 2017 - September 2017U.S. Census Bureau, 2015GNIS, 2008 - 2021

 Names.......GNIS, 2008 - 2021

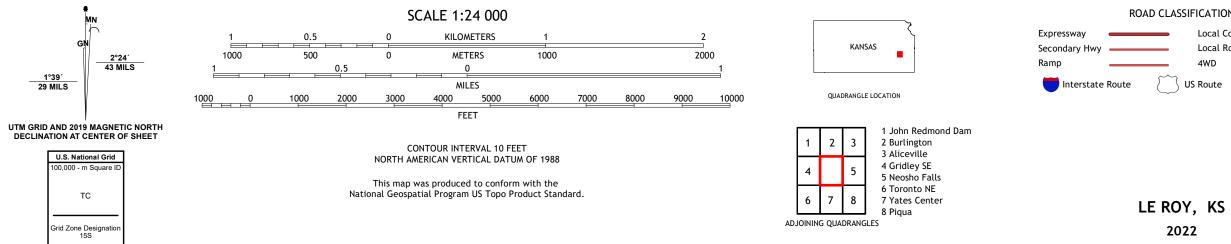
 Hydrography......Bitional Hydrography Dataset, 2001 - 2018

 Contours......National Elevation Dataset, 2006

 Boundaries......Bulkiple sources; see metadata file 2019 - 2021

 Public Land Survey System......BLM, 2018

 Wetlands......FWS National Wetlands Inventory 1985





2022

