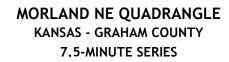
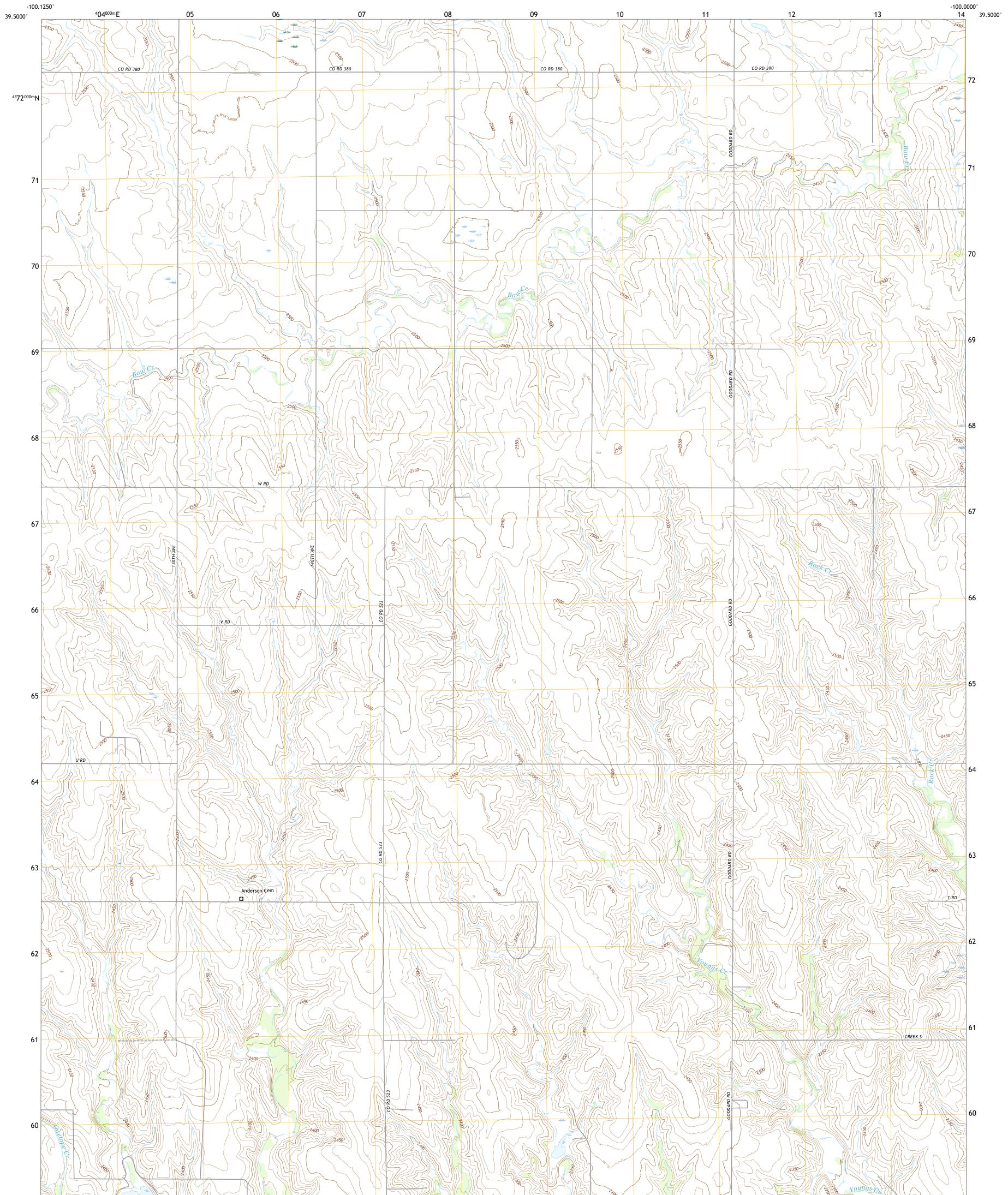


U.S. DEPARTMENT OF THE INTERIOR U.S. GEOLOGICAL SURVEY



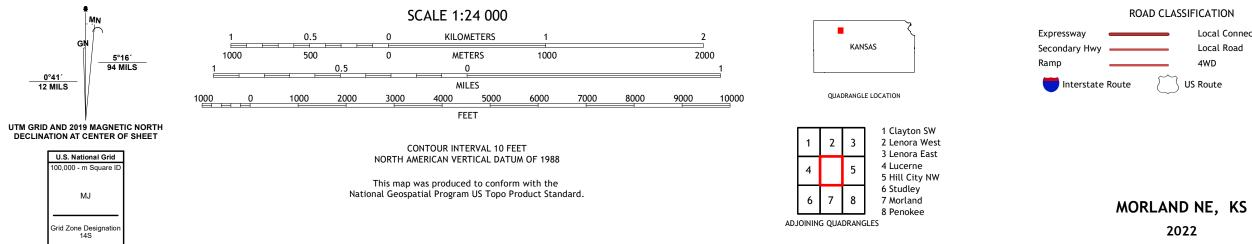






Produced by the United States Geological Survey North American Datum of 1983 (NAD83) World Geodetic System of 1984 (WGS84). Projection and 1 000-meter grid:Universal Transverse Mercator, Zone 14S This map is not a legal document. Boundaries may be generalized for this map scale. Private lands within government reservations may not be shown. Obtain permission before entering private lands.

0°41′ 12 MILS



ROAD CLASSIFICATION Local Connector Local Road Secondary Hwy 🗕 _____ 4WD _____ US Route State Route 🛑 Interstate Route

2022

