


Local Connector ————

State Route

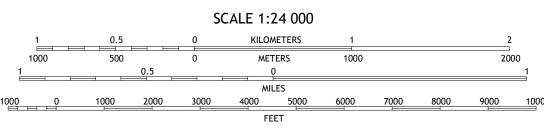
Local Road

4WD

US Route



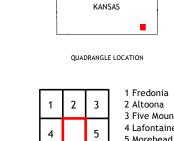
Grid Zone Designation 15S



CONTOUR INTERVAL 10 FEET NORTH AMERICAN VERTICAL DATUM OF 1988

This map was produced to conform with the National Geospatial Program US Topo Product Standard, 2011.

A metadata file associated with this product is draft version 0.6.18



Secondary Hwy -

Interstate Route

Ramp