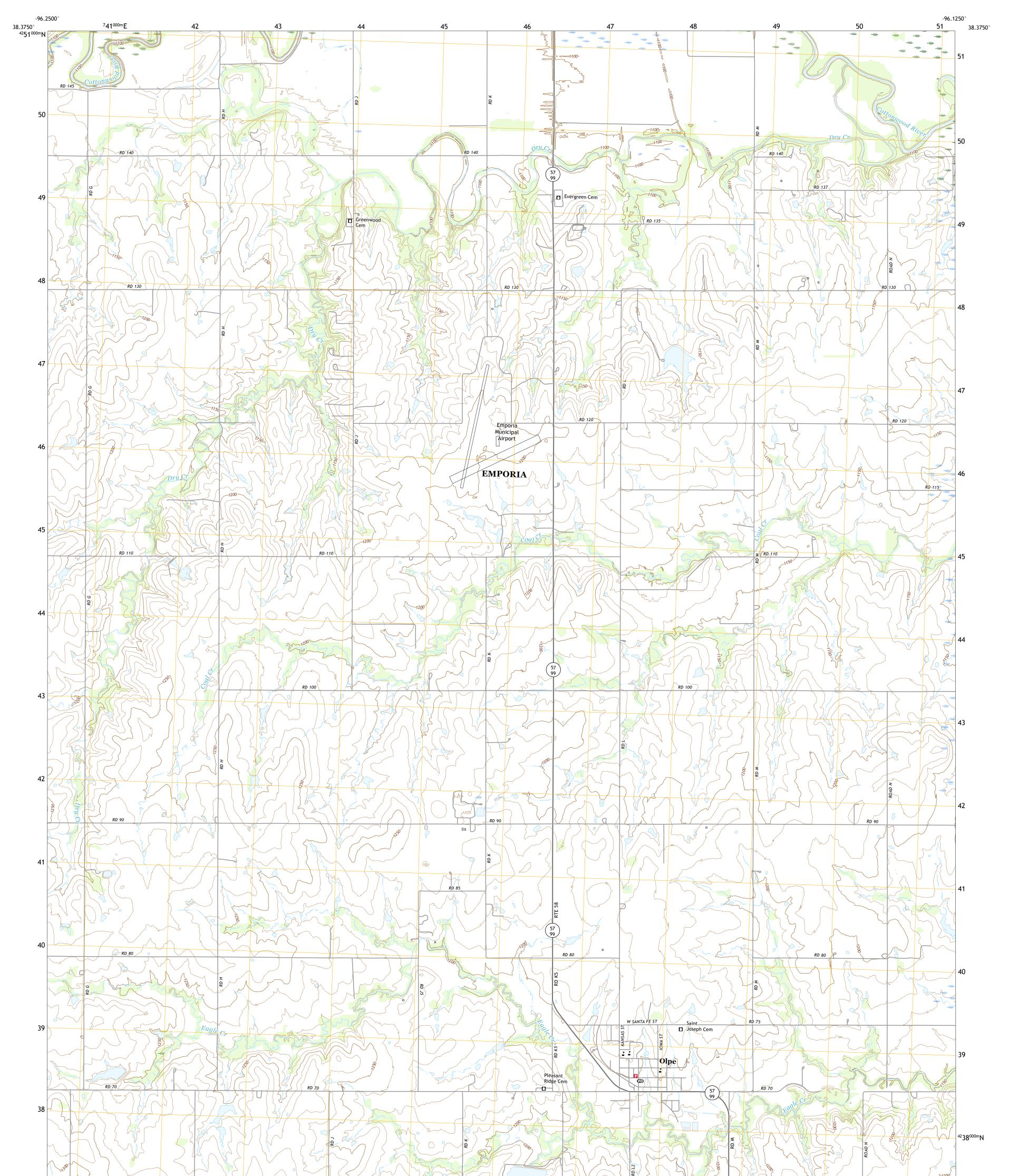
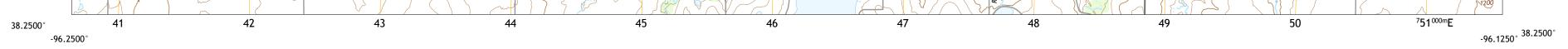


U.S. DEPARTMENT OF THE INTERIOR U.S. GEOLOGICAL SURVEY



OLPE QUADRANGLE KANSAS - LYON COUNTY 7.5-MINUTE SERIES





Produced by the United States Geological Survey North American Datum of 1983 (NAD83) World Geodetic System of 1984 (WGS84). Projection and 1 000-meter grid:Universal Transverse Mercator, Zone 14S This map is not a legal document. Boundaries may be generalized for this map scale. Private lands within government reservations may not be shown. Obtain permission before entering private lands.

Imagery.... Roads..... Names..... ...NAIP, July 2017 - September 2017

 Mainles.......GNIS, 1978 - 2018

 Hydrography......GNIS, 1978 - 2018

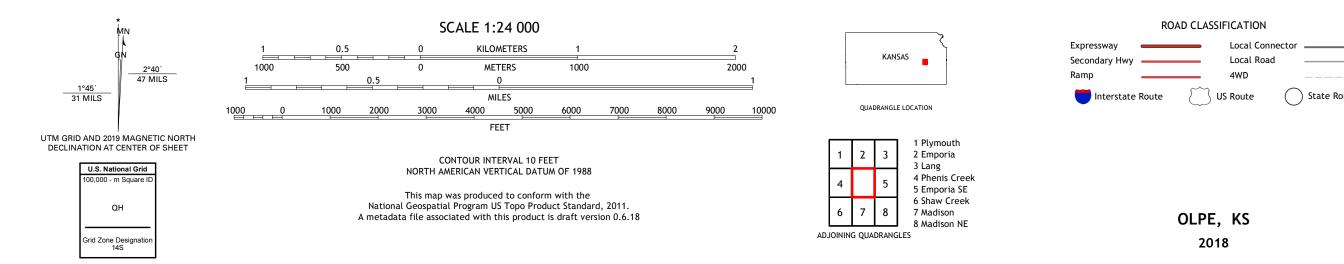
 Hydrography......National Hydrography Dataset, 2001 - 2018

 Contours......National Elevation Dataset, 2013

 Boundaries......Multiple sources; see metadata file 2016 - 2017

 Public Land Survey System.......BLM, 2016

 Wetlands......FWS National Wetlands Inventory 1985





_

State Route