
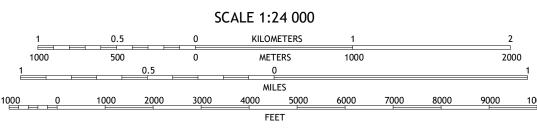


This map is not a legal document. Boundaries may be

generalized for this map scale. Private lands within government reservations may not be shown. Obtain permission before

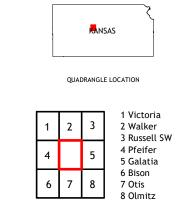


Grid Zone Designation



CONTOUR INTERVAL 10 FEET NORTH AMERICAN VERTICAL DATUM OF 1988

This map was produced to conform with the National Geospatial Program US Topo Product Standard.



ADJOINING QUADRANGLES

Secondary Hwy -

Local Road

State Route

4WD

US Route