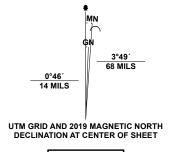


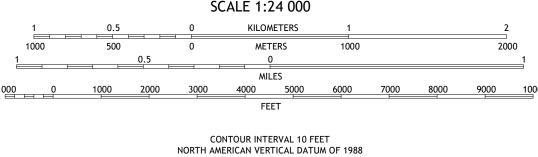
This map is not a legal document. Boundaries may be

entering private lands.

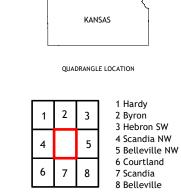
generalized for this map scale. Private lands within government reservations may not be shown. Obtain permission before



14T 14S 40°N



This map was produced to conform with the National Geospatial Program US Topo Product Standard.



ADJOINING QUADRANGLES