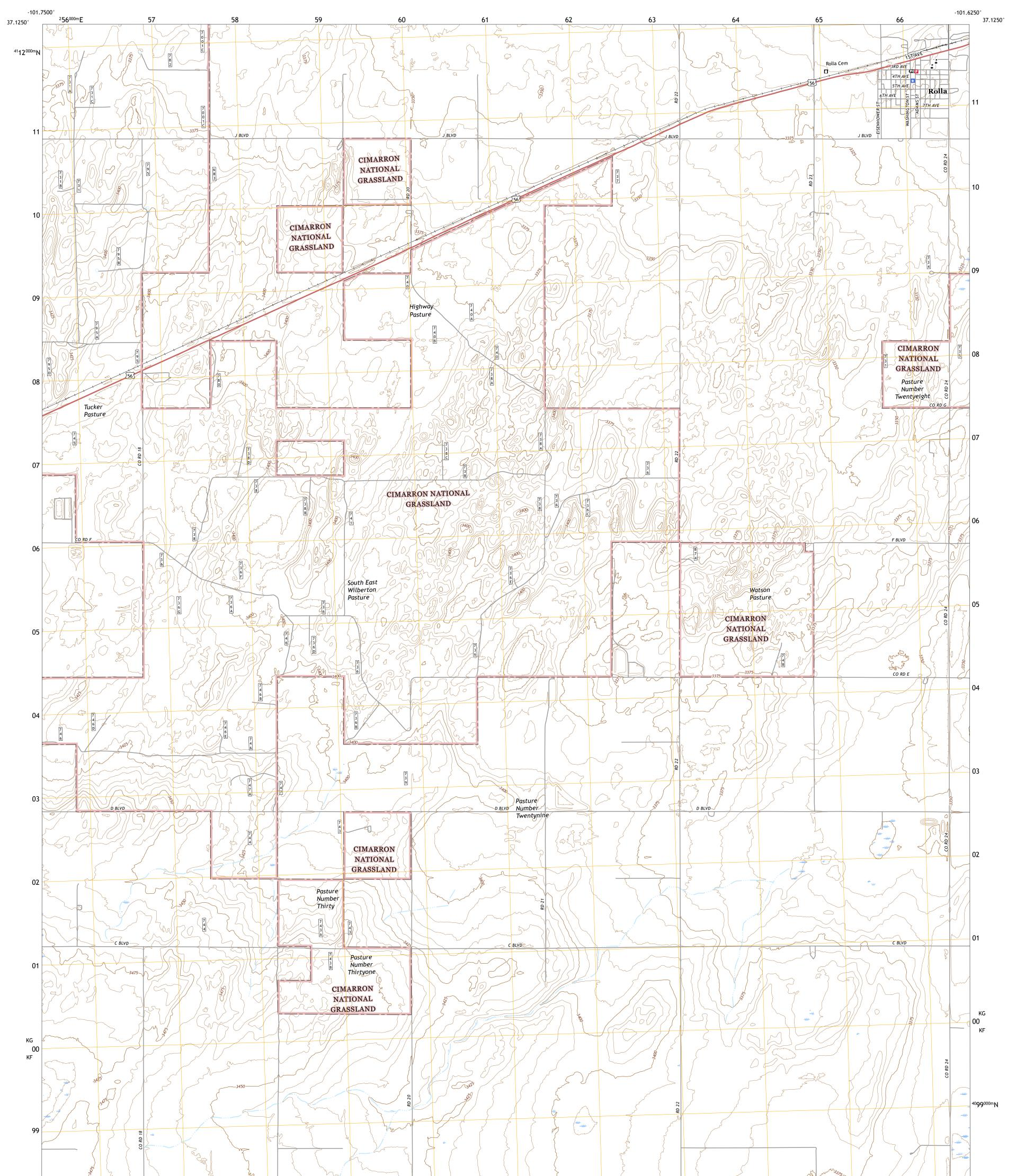


U.S. DEPARTMENT OF THE INTERIOR U.S. GEOLOGICAL SURVEY



USEST SEPARCE USEST SEPARCE


ROLLA QUADRANGLE KANSAS - MORTON COUNTY 7.5-MINUTE SERIES

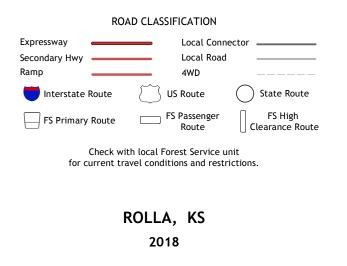




Produced by the United States Geological Survey North American Datum of 1983 (NAD83) World Geodetic System of 1984 (WGS84). Projection and 1 000-meter grid: Universal Transverse Mercator, Zone 14S This map is not a legal document. Boundaries may be generalized for this map scale. Private lands within government reservations may not be shown. Obtain permission before entering private lands.

.....NAIP, July 2017 - September 2017 Imagery... Roads..... NamesGNIS, 1978 - 2018HydrographyAtaset, 2005 - 2018ContoursNational Hydrography Dataset, 2007BoundariesMultiple sources; see metadata file 2016 - 2017PublicLandSurveySystemButlandsInventory1985





1 Elkhart NE

2 Rolla NW

3 Rolla NE

4 Wilburton

5 Rolla SE

6 Eva NE

7 Hough NW

8 Hough NE

NSN. 7 6 4 3 0 1 6 3 6 7 6 5 3 NGA REF NO. US GS X 2 4 K 3 8 4 6 3