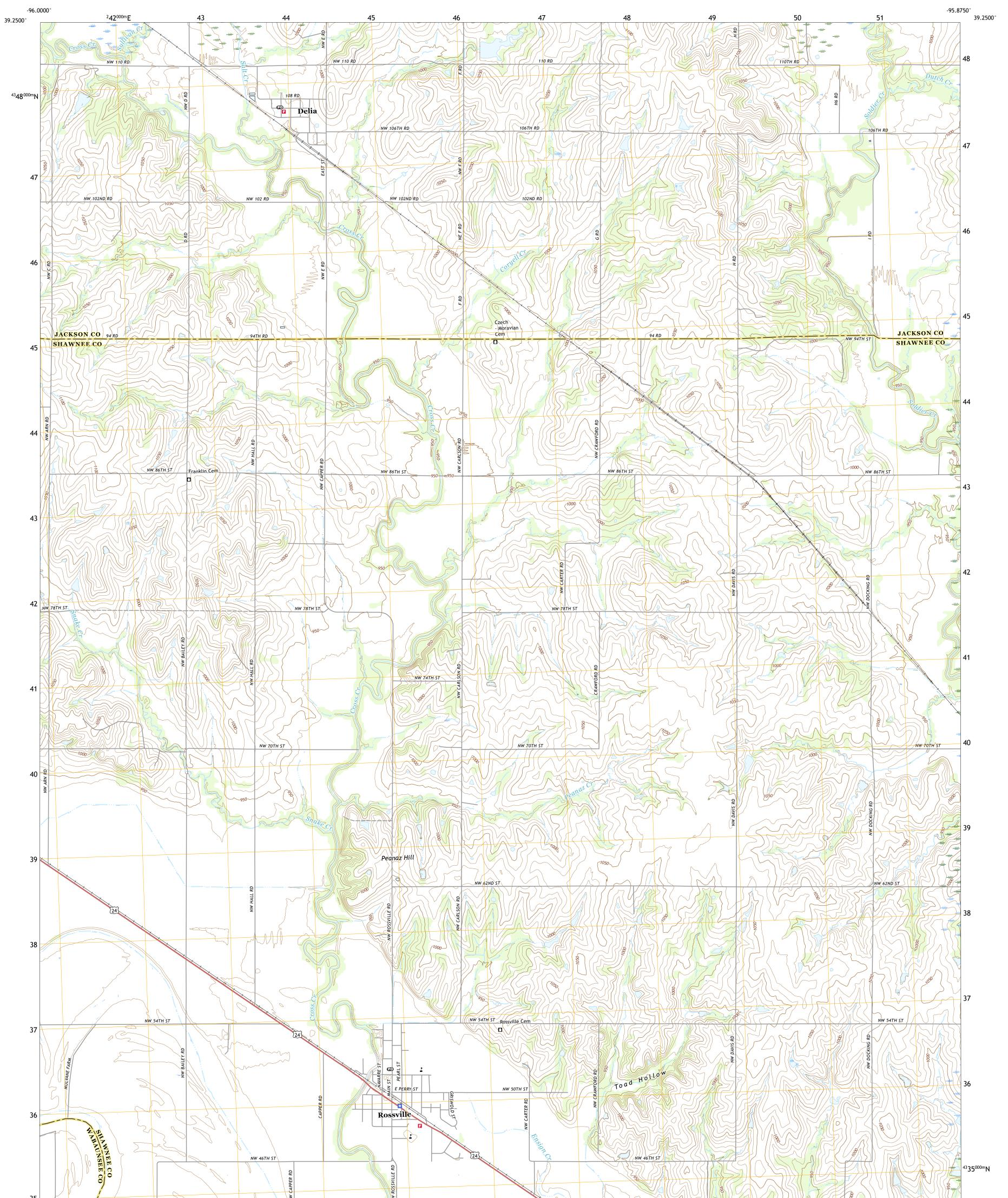



## U.S. DEPARTMENT OF THE INTERIOR U.S. GEOLOGICAL SURVEY




ROSSVILLE QUADRANGLE KANSAS 7.5-MINUTE SERIES





Produced by the United States Geological Survey North American Datum of 1983 (NAD83) World Geodetic System of 1984 (WGS84). Projection and 1 000-meter grid:Universal Transverse Mercator, Zone 14S\15S This map is not a legal document. Boundaries may be generalized for this map scale. Private lands within government reservations may not be shown. Obtain permission before entering private lands.



Local Connector Local Road \_\_\_\_ State Route

## NSN. 7643016367669 NGA REF NO. US GS X 24 K 38 684