
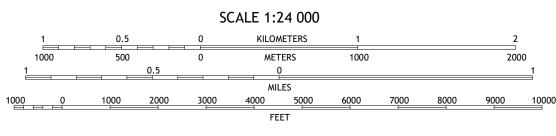


Produced by the United States Geological Survey



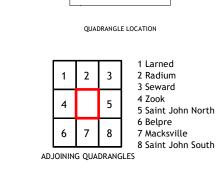
Grid Zone Designation



CONTOUR INTERVAL 5 FEET

NORTH AMERICAN VERTICAL DATUM OF 1988

This map was produced to conform with the National Geospatial Program US Topo Product Standard.



KANSAS