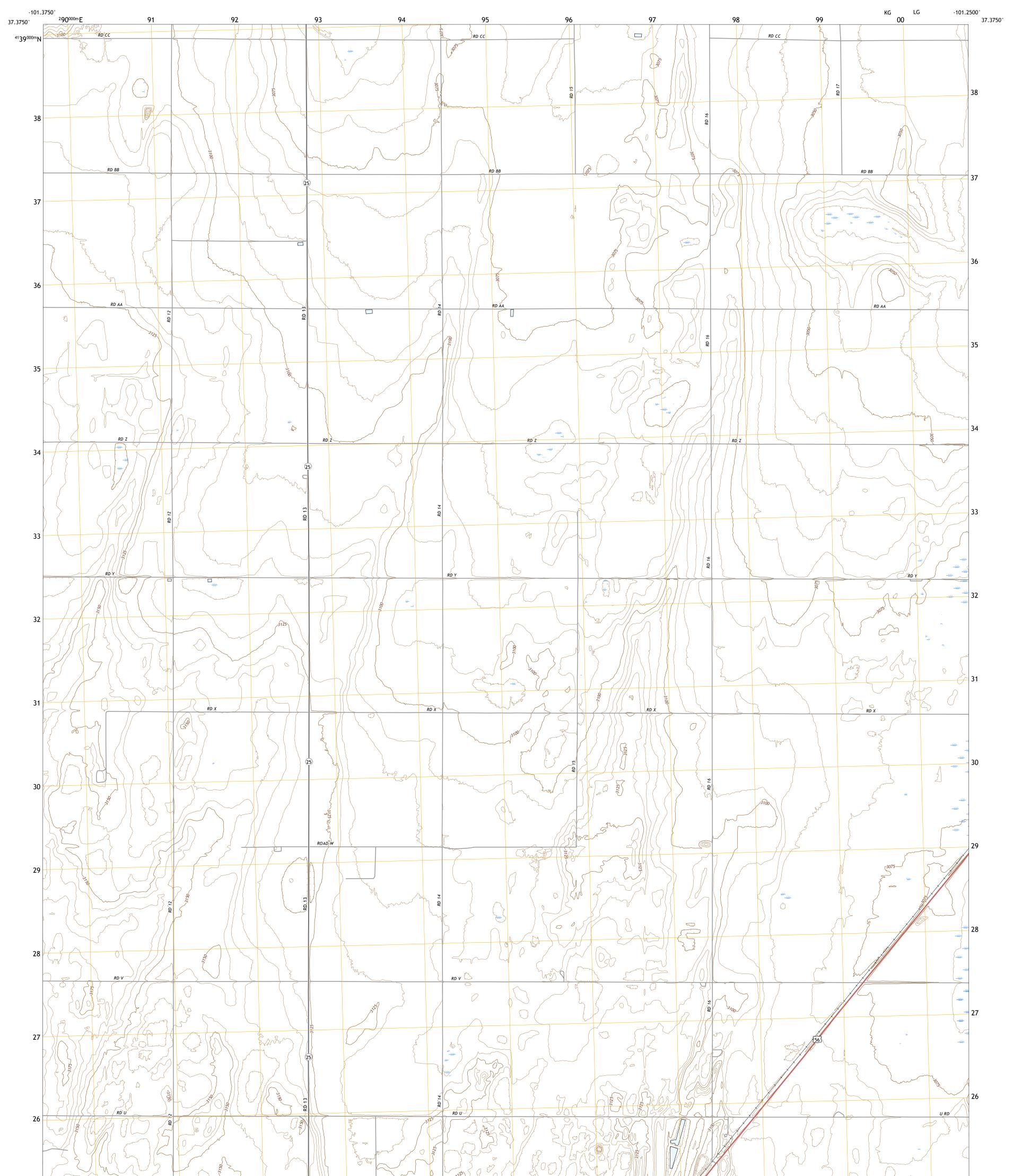



## U.S. DEPARTMENT OF THE INTERIOR U.S. GEOLOGICAL SURVEY



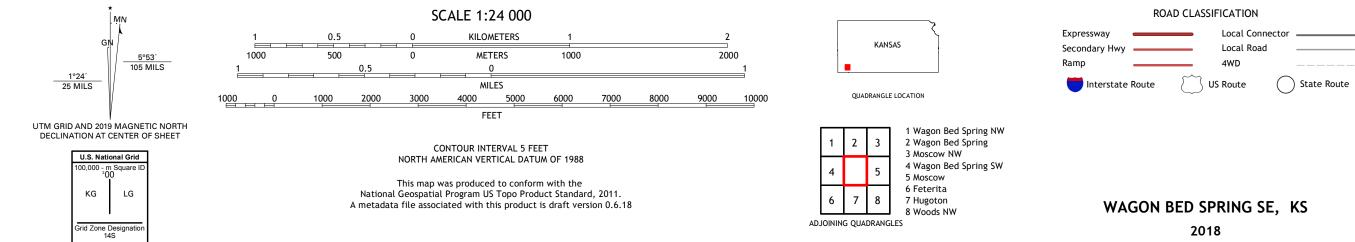
## WAGON BED SPRING SE QUADRANGLE KANSAS - STEVENS COUNTY 7.5-MINUTE SERIES





Produced by the United States Geological Survey North American Datum of 1983 (NAD83) World Geodetic System of 1984 (WGS84). Projection and 1 000-meter grid:Universal Transverse Mercator, Zone 145 This map is not a legal document. Boundaries may be generalized for this map scale. Private lands within government reservations may not be shown. Obtain permission before entering private lands.

Imagery.......NAIP, July 2017 - September 2017Roads......NAIP, July 2017 - September 2017Roads.......NationalNames.......GNIS, Not AvailableHydrography.....NationalHydrography.....NationalElevationDataset, 2017Boundaries......MultipleSources; seemetadataFile 2016PublicLandSurveySystem.......BLM, 2016WetlandsInventory1985



## NSN. 76430163X24K47128