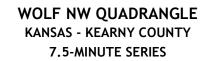
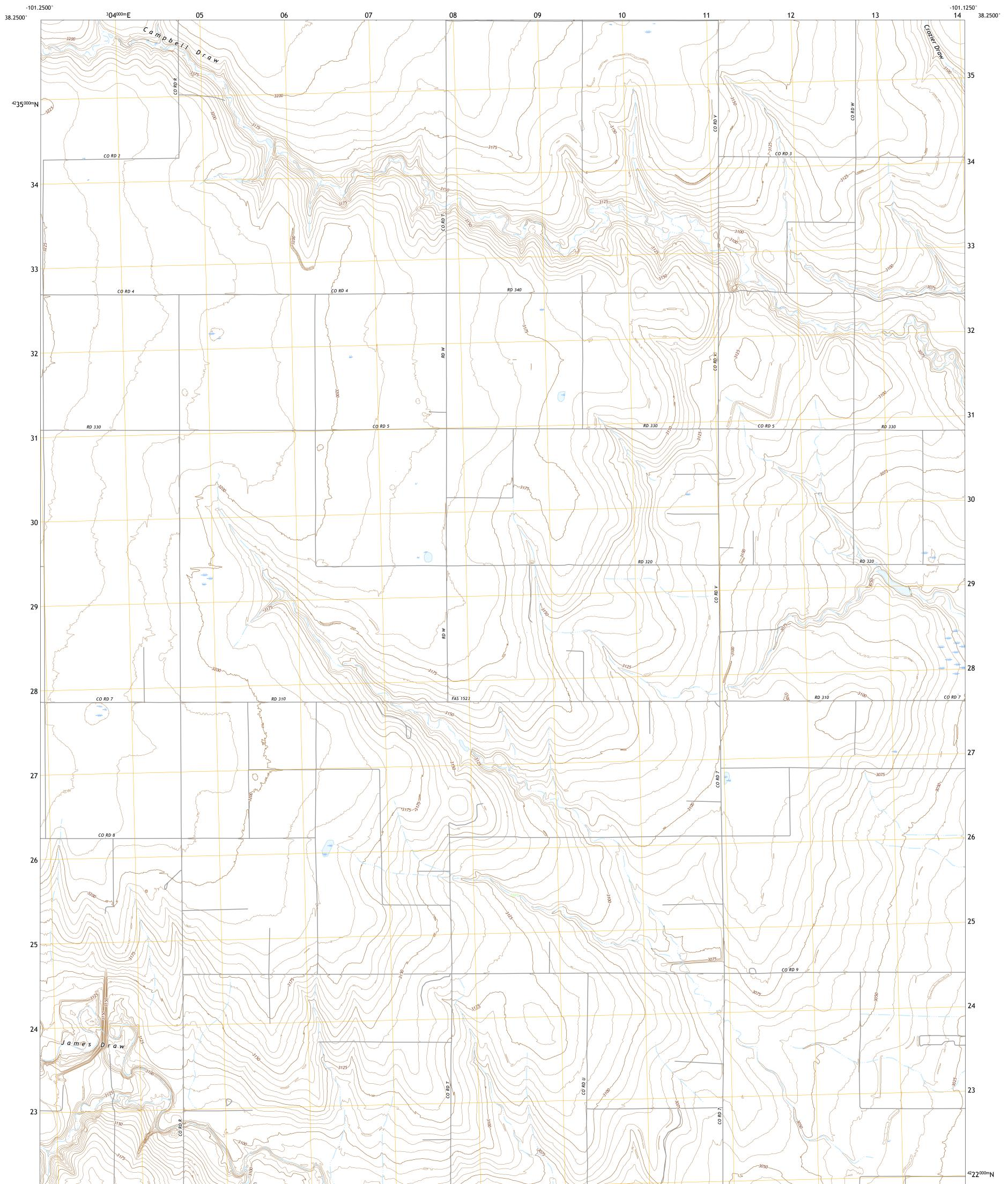


U.S. DEPARTMENT OF THE INTERIOR U.S. GEOLOGICAL SURVEY









Produced by the United States Geological Survey North American Datum of 1983 (NAD83) World Geodetic System of 1984 (WGS84). Projection and 1 000-meter grid:Universal Transverse Mercator, Zone 14S This map is not a legal document. Boundaries may be generalized for this map scale. Private lands within government reservations may not be shown. Obtain permission before entering private lands.

Imagery.... Roads..... Names.....NAIP, July 2017 - September 2017 U.S. Census Bureau, 2018GNIS, 2015 - 2017

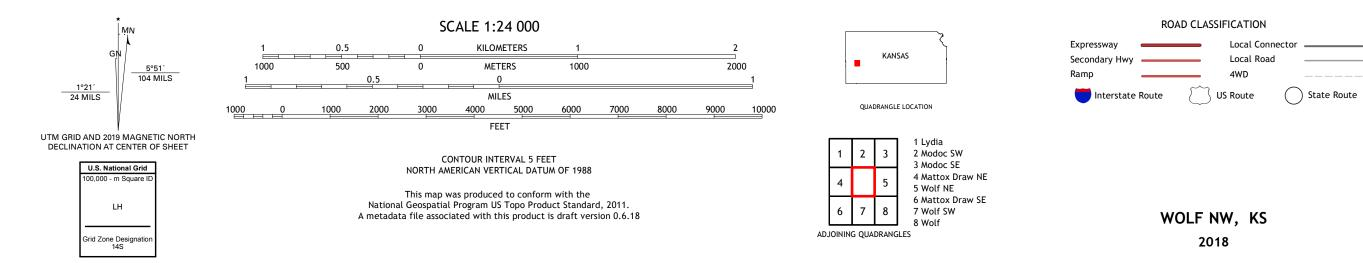
 National
 Hydrography
 Dataset, 2006 - 2018

 Contours
 National
 Elevation
 Dataset, 2014 - 2018

 Boundaries
 Multiple
 sources; see
 metadata
 file
 2016 - 2017

 Public
 Land
 Survey
 System
 BLM, 2016
 2016

 Wetlands
 FWS
 National
 Wetlands
 Inventory
 1985



NSN. 7643016367964 NGA REF NO. USGSX24K49670
