
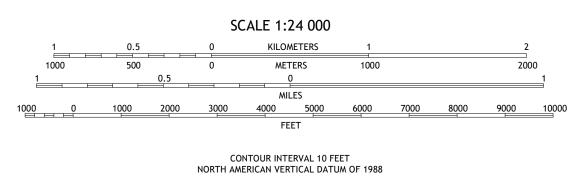


Produced by the United States Geological Survey

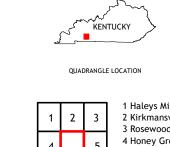


U.S. National Grid 100,000 - m Square ID

Grid Zone Designation



This map was produced to conform with the National Geospatial Program US Topo Product Standard.



Secondary Hwy -

Interstate Route

Ramp