


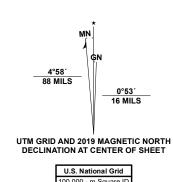
Local Connector —

Local Road

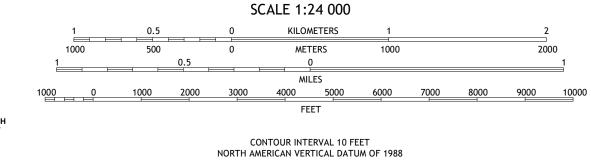
4WD



-85.6250°

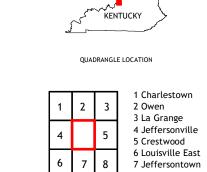


Grid Zone Designati 16S



This map was produced to conform with the

National Geospatial Program US Topo Product Standard.



ADJOINING QUADRANGLES

8 Fisherville

ROAD CLASSIFICATION

Secondary Hwy

Ramp