


Wetlands

 $38.0000^{\circ}$ 

-82.8750°

Wetlands...

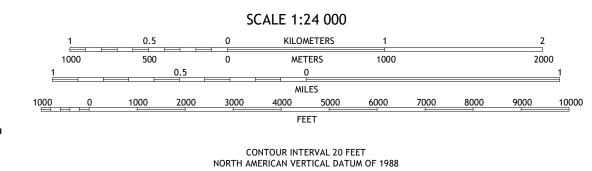


LC

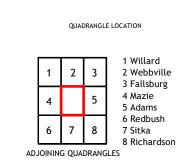
Grid Zone Designation 17S

39

38



This map was produced to conform with the National Geospatial Program US Topo Product Standard.



KENTUCKY

43