

ROAD CLASSIFICATION

US Route

Local Connector ____

State Route

Local Road


4WD

Wetlands

Produced by the United States Geological Survey

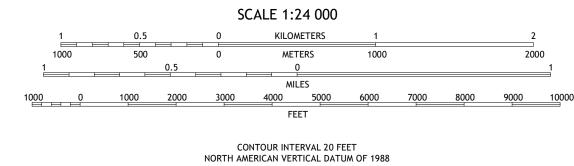
Boundaries....

Wetlands....

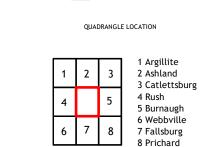


LC

Grid Zone Designation 17S



This map was produced to conform with the National Geospatial Program US Topo Product Standard.



KENTUCKY

Secondary Hwy -

Interstate Route

Ramp