




..FWS National Wetlands Inventory 1982 - 1983


Produced by the United States Geological Survey



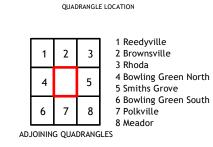
EG

EF

Grid Zone Designation



This map was produced to conform with the National Geospatial Program US Topo Product Standard.



KENTUCKY