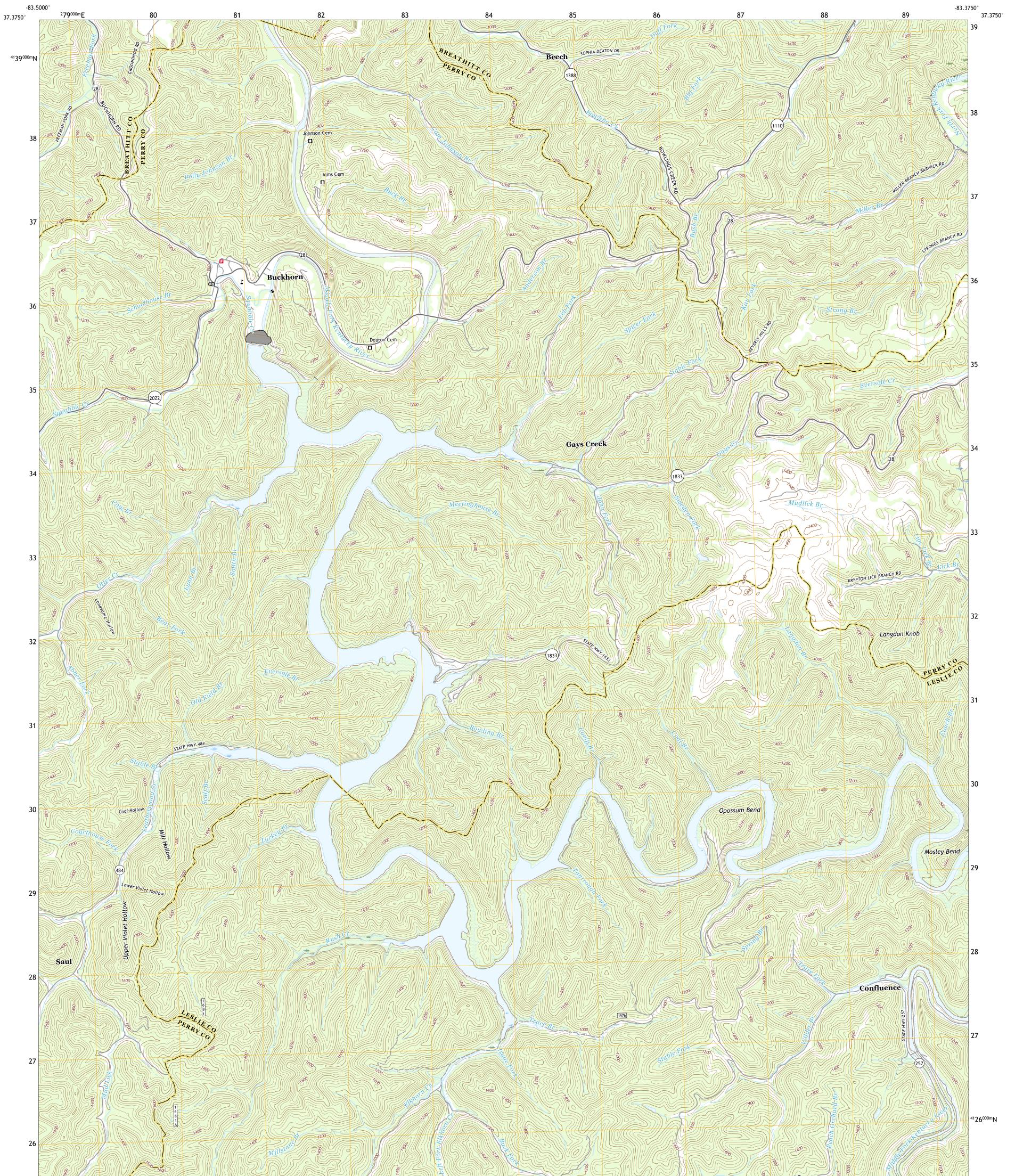



U.S. DEPARTMENT OF THE INTERIOR U.S. GEOLOGICAL SURVEY




BUCKHORN QUADRANGLE KENTUCKY 7.5-MINUTE SERIES





Produced by the United States Geological Survey North American Datum of 1983 (NAD83) World Geodetic System of 1984 (WGS84). Projection and 1 000-meter grid:Universal Transverse Mercator, Zone 17S This map is not a legal document. Boundaries may be generalized for this map scale. Private lands within government reservations may not be shown. Obtain permission before entering private lands.

Imagery......NAIP, May 2016 - September 2016Roads......U.S.Eureau, 2016Names......GNIS, 1979 - 2019Hydrography.....NationalHydrography Dataset, 2002Contours.....NationalElevation Dataset, 2002 - 2017Boundaries.....Multiplesources; see metadata fileWetlands......FWSNationalWetlandsInventory1983-



 Expressway
 Local Connector

 Secondary Hwy
 Local Road

 Ramp
 4WD

 Interstate Route
 US Route
 State Route



NSN. 7643016368067 NGA REF NO. US GS X 24 K 59 2 2