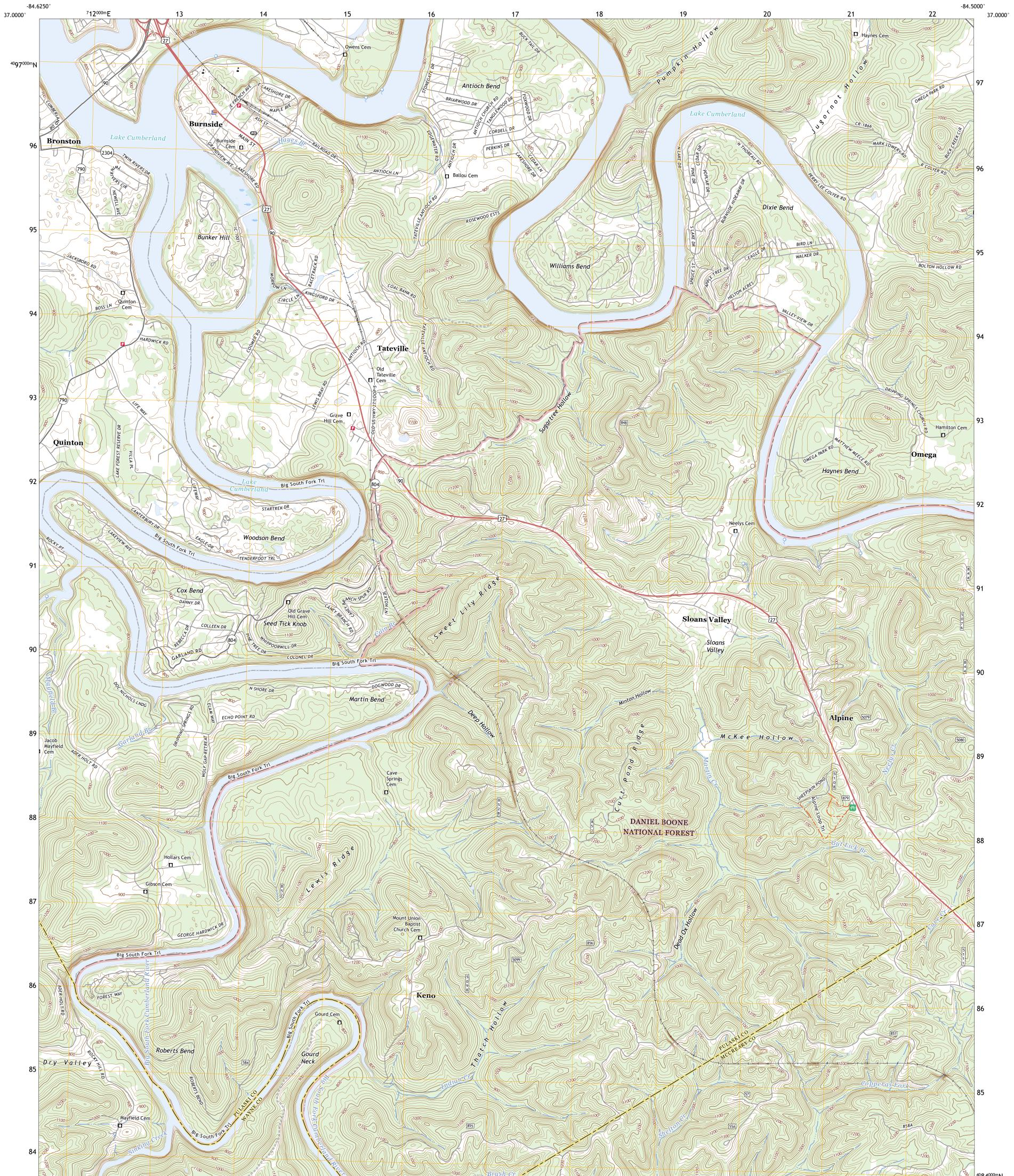


U.S. DEPARTMENT OF THE INTERIOR U.S. GEOLOGICAL SURVEY

The National Map US Topo

USEST SEPARCE USEST SEPARCE

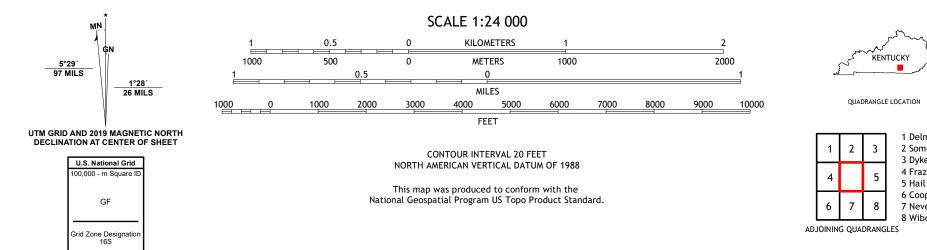
BURNSIDE QUADRANGLE KENTUCKY 7.5-MINUTE SERIES





Produced by the United States Geological Survey North American Datum of 1983 (NAD83) World Geodetic System of 1984 (WGS84). Projection and 1 000-meter grid:Universal Transverse Mercator, Zone 16S This map is not a legal document. Boundaries may be generalized for this map scale. Private lands within government reservations may not be shown. Obtain permission before entering private lands.

Imagery.....NAIP, May 2020 - May 2020 Roads.....U.S. Census Bureau, 2016 Roads within US Forest Service Lands......FSTopo Data with limited Forest Service updates, 2012 Names..... Hydrography... Contours..... Boundaries.. Wetlands.....FWS National Wetlands Inventory 1981



ROAD CLASSIFICATION

1 Delmer

3 Dykes 4 Frazer

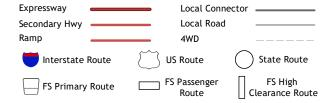
5 Hail

2 Somerset

6 Coopersville

7 Nevelsville

8 Wiborg



Check with local Forest Service unit for current travel conditions and restrictions.

BURNSIDE, KY

2022