


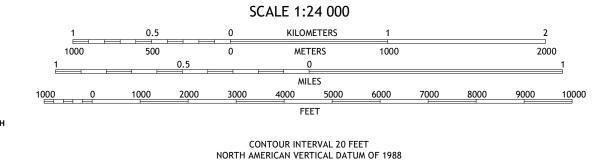
38.3750°

-83.6250°

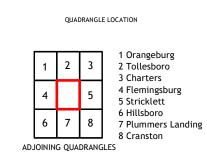


KC

Grid Zone Designatio 17S



This map was produced to conform with the National Geospatial Program US Topo Product Standard.



KENTUCKY

38.3750° -83.5000°

<sup>2</sup>81<sup>000m</sup>E