

North American Datum of 1983 (NAD83) World Geodetic System of 1984 (WGS84). Projection and 1 000-meter grid:Universal Transverse Mercator, Zone 17S


entering private lands.

Hydrography.....

Imagery.... Roads..... Names.....

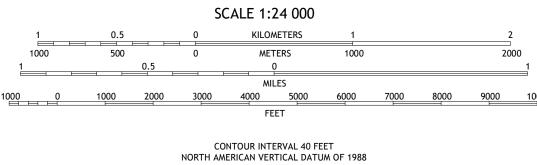
Boundaries....

Wetlands...

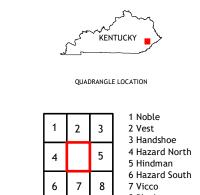


LB

Grid Zone Designation 17S



This map was produced to conform with the National Geospatial Program US Topo Product Standard.



ADJOINING QUADRANGLES

8 Blackey

