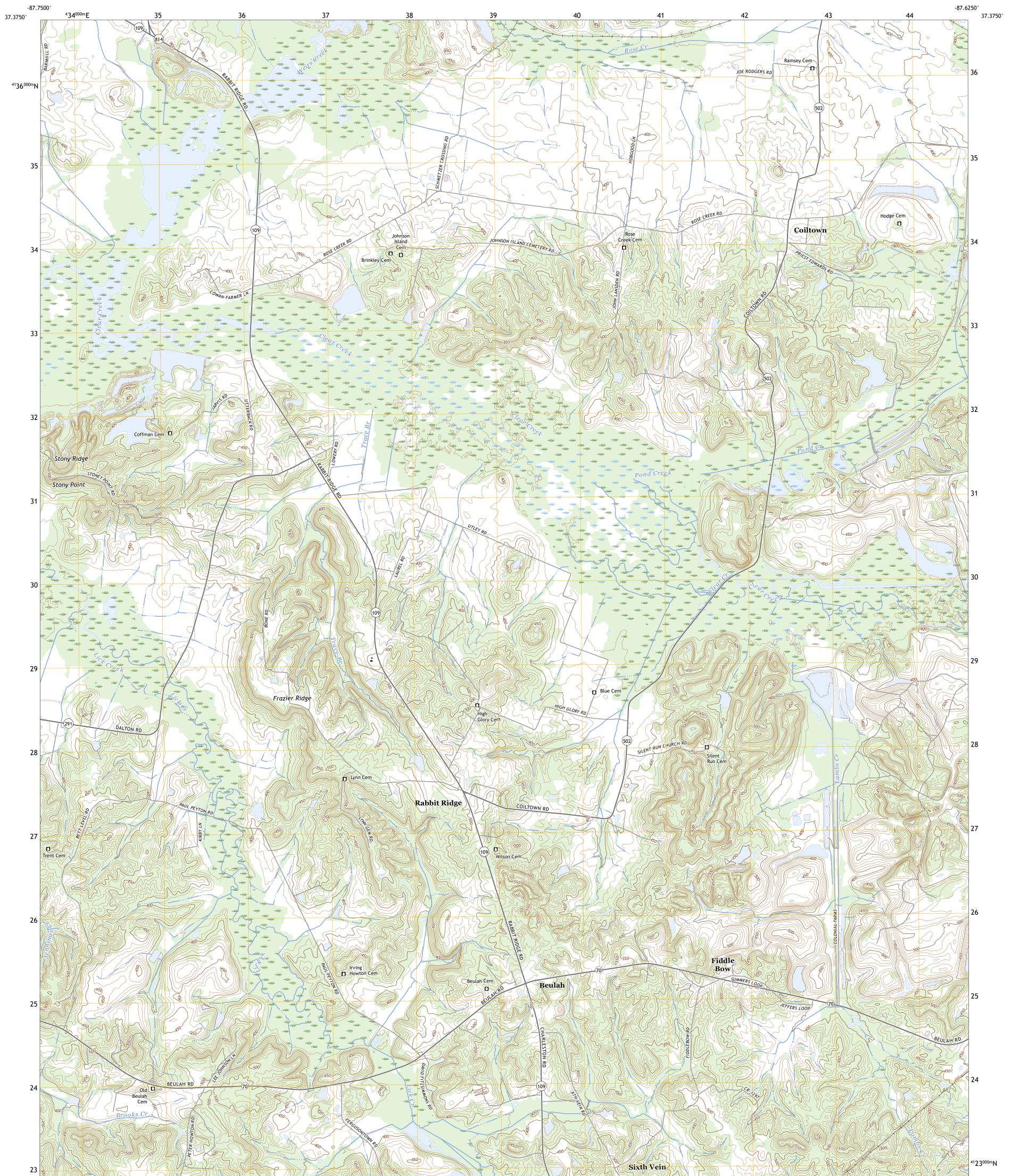


## U.S. DEPARTMENT OF THE INTERIOR U.S. GEOLOGICAL SURVEY

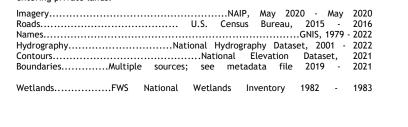


COILTOWN QUADRANGLE KENTUCKY - HOPKINS COUNTY 7.5-MINUTE SERIES





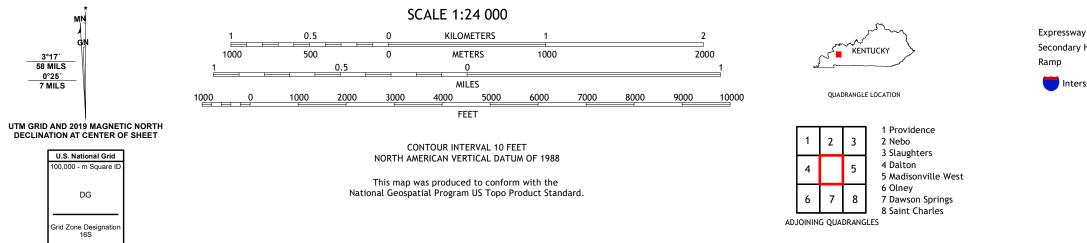
Produced by the United States Geological Survey North American Datum of 1983 (NAD83) World Geodetic System of 1984 (WGS84). Projection and 1 000-meter grid:Universal Transverse Mercator, Zone 165 This map is not a legal document. Boundaries may be generalized for this map scale. Private lands within government reservations may not be shown. Obtain permission before entering private lands.



МŅ

3°17′ 58 MILS

0°25′ 7 MILS



ROAD CLASSIFICATION Local Connector 🛛 🗕 Expressway Local Road Secondary Hwy \_\_\_\_\_ 4WD US Route State Route 🛑 Interstate Route

COILTOWN, KY

2022

