



USEST SEPARCE USEST SEPARCE

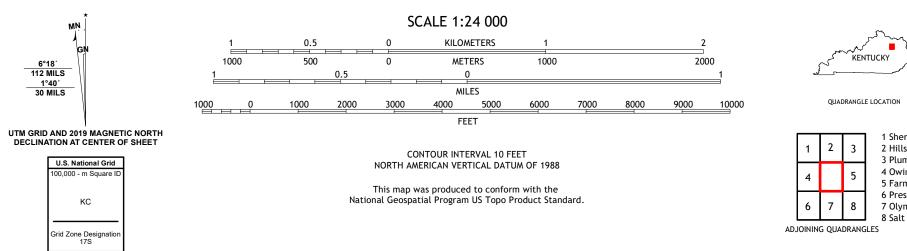
COLFAX QUADRANGLE KENTUCKY 7.5-MINUTE SERIES

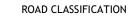




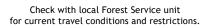
Produced by the United States Geological Survey North American Datum of 1983 (NAD83) World Geodetic System of 1984 (WGS84). Projection and 1 000-meter grid:Universal Transverse Mercator, Zone 175 This map is not a legal document. Boundaries may be generalized for this map scale. Private lands within government reservations may not be shown. Obtain permission before entering private lands.

Imagery.....NAIP, June 2020 - June 2020 Roads.....U.S. Census Bureau, 2016 Roads within US Forest Service Lands.......FSTopo Data Names..... Hydrography.... Contours..... Boundaries.... Wetlands......FWS National Wetlands Inventory 1983 - 1985









1 Sherburne

3 Plummers Landing

2 Hillsboro

4 Owingsville 5 Farmers

6 Preston 7 Olympia

8 Salt Lick

COLFAX, KY

2022