
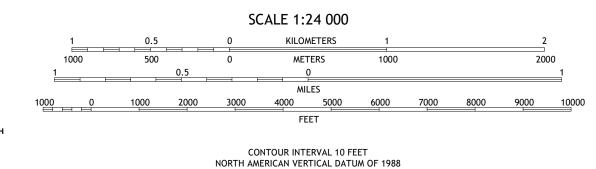


Produced by the United States Geological Survey



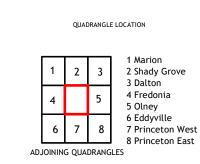
DG

Grid Zone Designation 16S



This map was produced to conform with the

National Geospatial Program US Topo Product Standard.



KENTUCKY