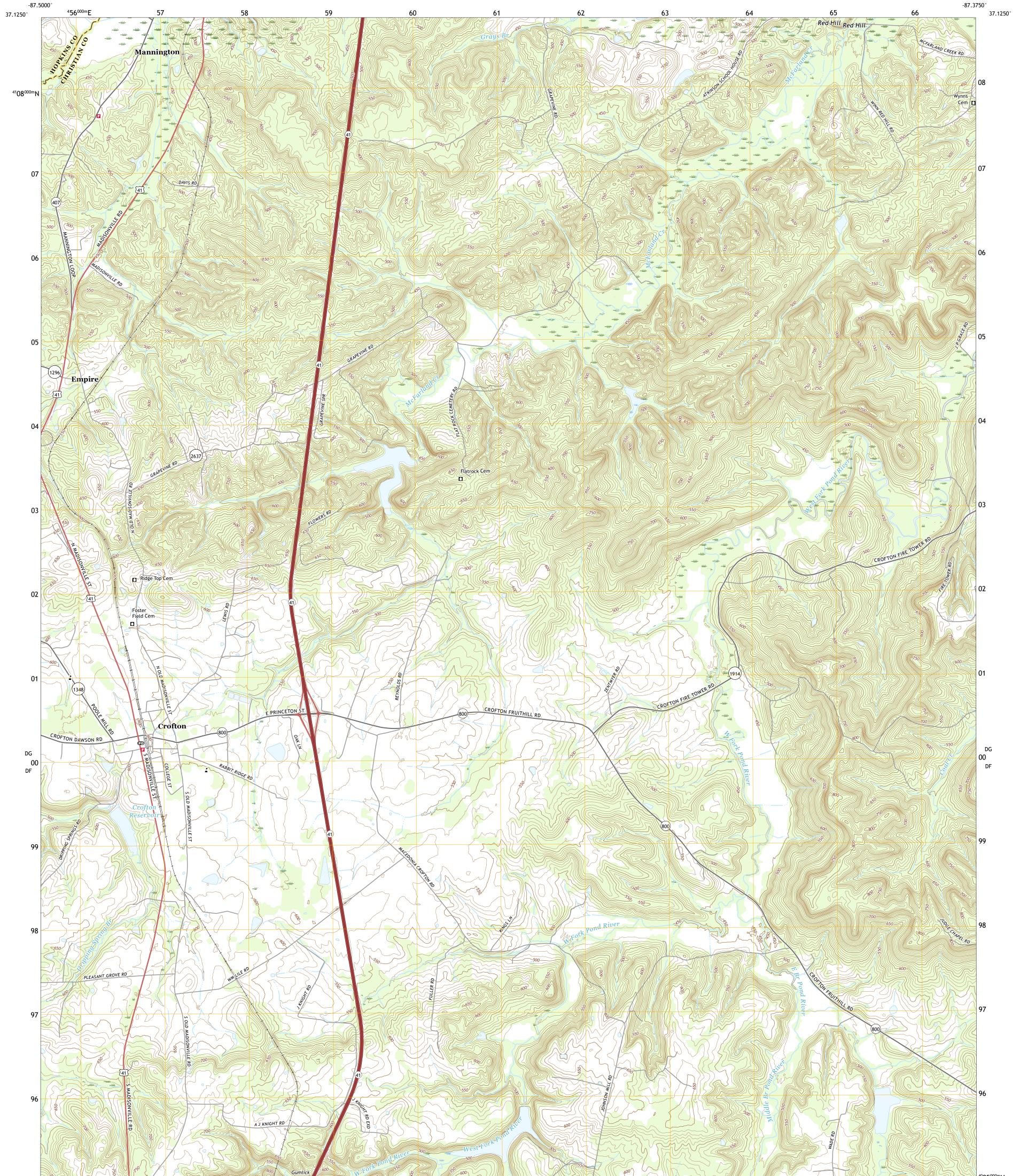
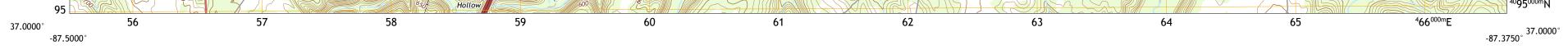


U.S. DEPARTMENT OF THE INTERIOR U.S. GEOLOGICAL SURVEY



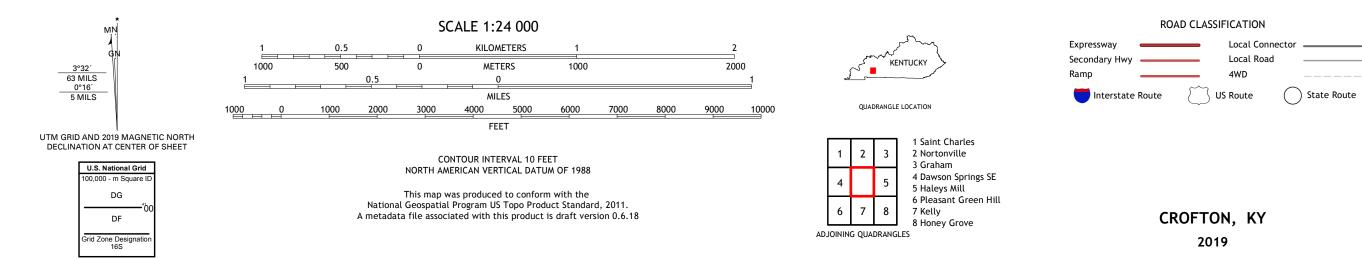
CROFTON QUADRANGLE KENTUCKY 7.5-MINUTE SERIES





Produced by the United States Geological Survey North American Datum of 1983 (NAD83) World Geodetic System of 1984 (WGS84). Projection and 1 000-meter grid:Universal Transverse Mercator, Zone 16S This map is not a legal document. Boundaries may be generalized for this map scale. Private lands within government reservations may not be shown. Obtain permission before entering private lands.

Imagery......NAIP, May 2016 - September 2016Roads......U.S.CensusBureau,2015Names......GNIS, 1979 - 2018Hydrography.....National Hydrography Dataset, 2001 - 2018Contours.....National Elevation Dataset, 2002 - 2016Boundaries.....Multiple sources; see metadata file 2017 - 2018Wetlands......FWSNational WetlandsInventory1981 - 1982



NSN. 7 6 4 3 0 1 6 3 6 8 1 3 3 NGA REF NO. US GS X 2 4 K 1 0 7 6 7