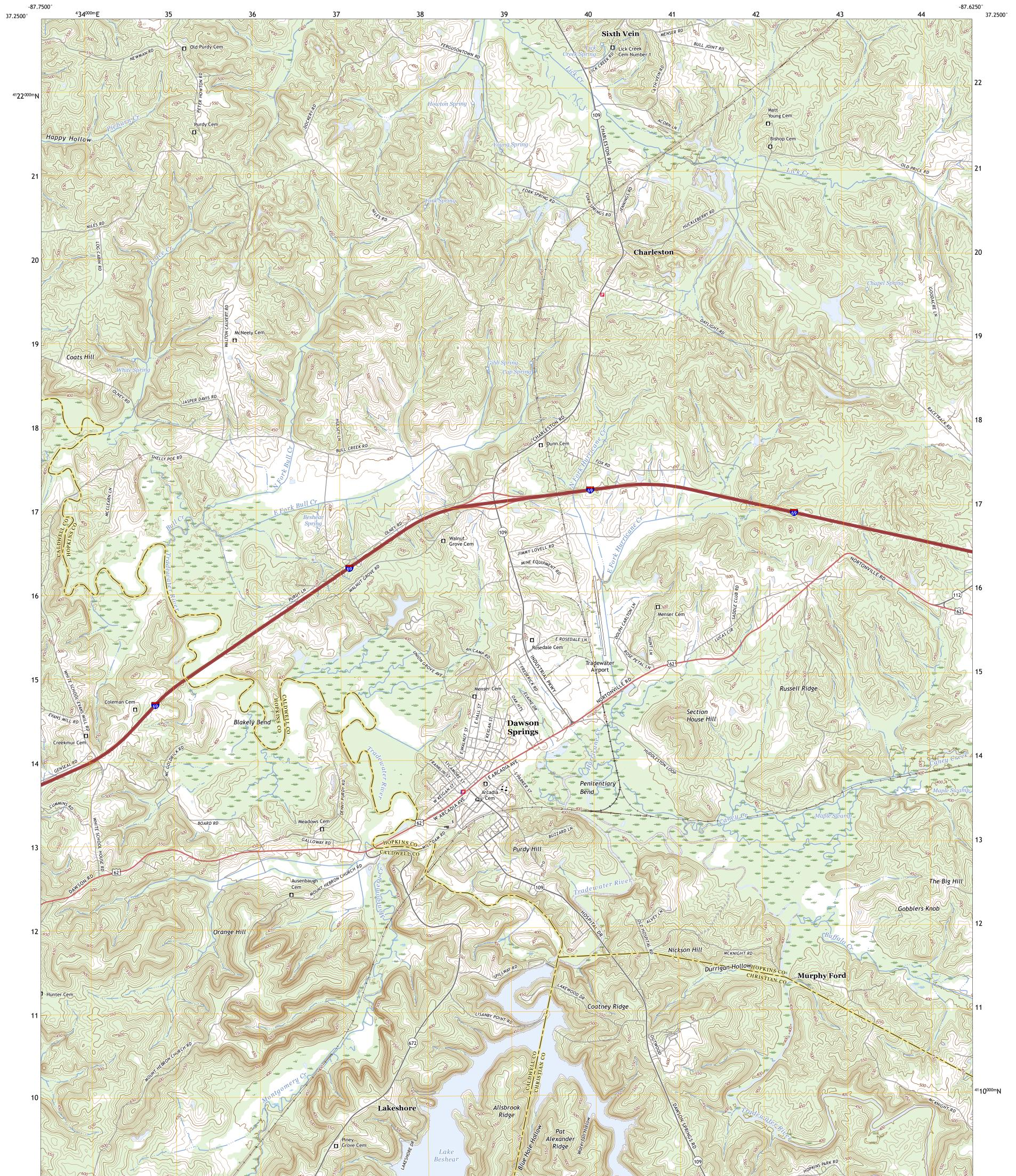






DAWSON SPRINGS QUADRANGLE KENTUCKY 7.5-MINUTE SERIES



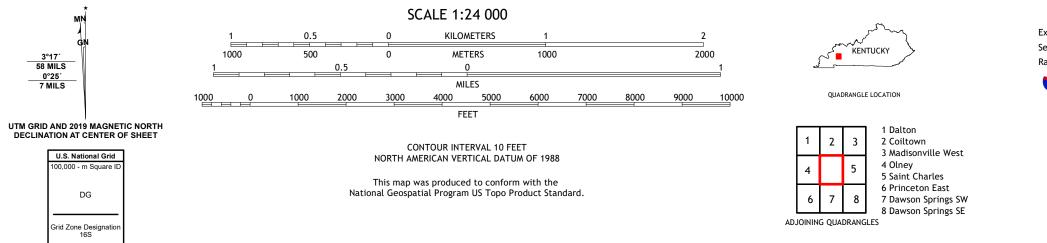


Produced by the United States Geological Survey North American Datum of 1983 (NAD83) World Geodetic System of 1984 (WGS84). Projection and 1 000-meter grid:Universal Transverse Mercator, Zone 16S This map is not a legal document. Boundaries may be generalized for this map scale. Private lands within government reservations may not be shown. Obtain permission before entering private lands.



3°17′ 58 MILS

0°25′ 7 MILS



ROAD CLASSIFICATION Local Connector 🛛 🗕 Expressway Local Road Secondary Hwy _____ Ramp 4WD US Route State Route 🛑 Interstate Route

DAWSON SPRINGS, KY

2022

