
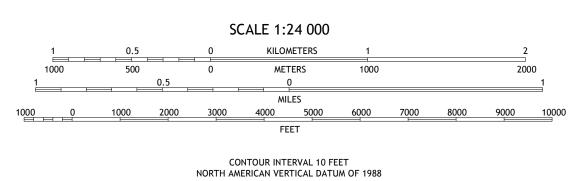


36.6250°

-87.6250°

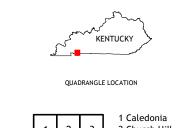


Grid Zone Designation 16S



This map was produced to conform with the National Geospatial Program US Topo Product Standard, 2011. A metadata file associated with this product is draft version 0.6.18

FORT CAMPBELL MILITARY RES







53

455^{000m}E

-87.5000° 36.6250°