


699<sup>000m</sup>E

-84.7500° 37.3750°

89

37.3750°

-84.8750°




FG

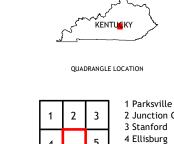
Grid Zone Designation

91

92



This map was produced to conform with the National Geospatial Program US Topo Product Standard.



ADJOINING QUADRANGLES