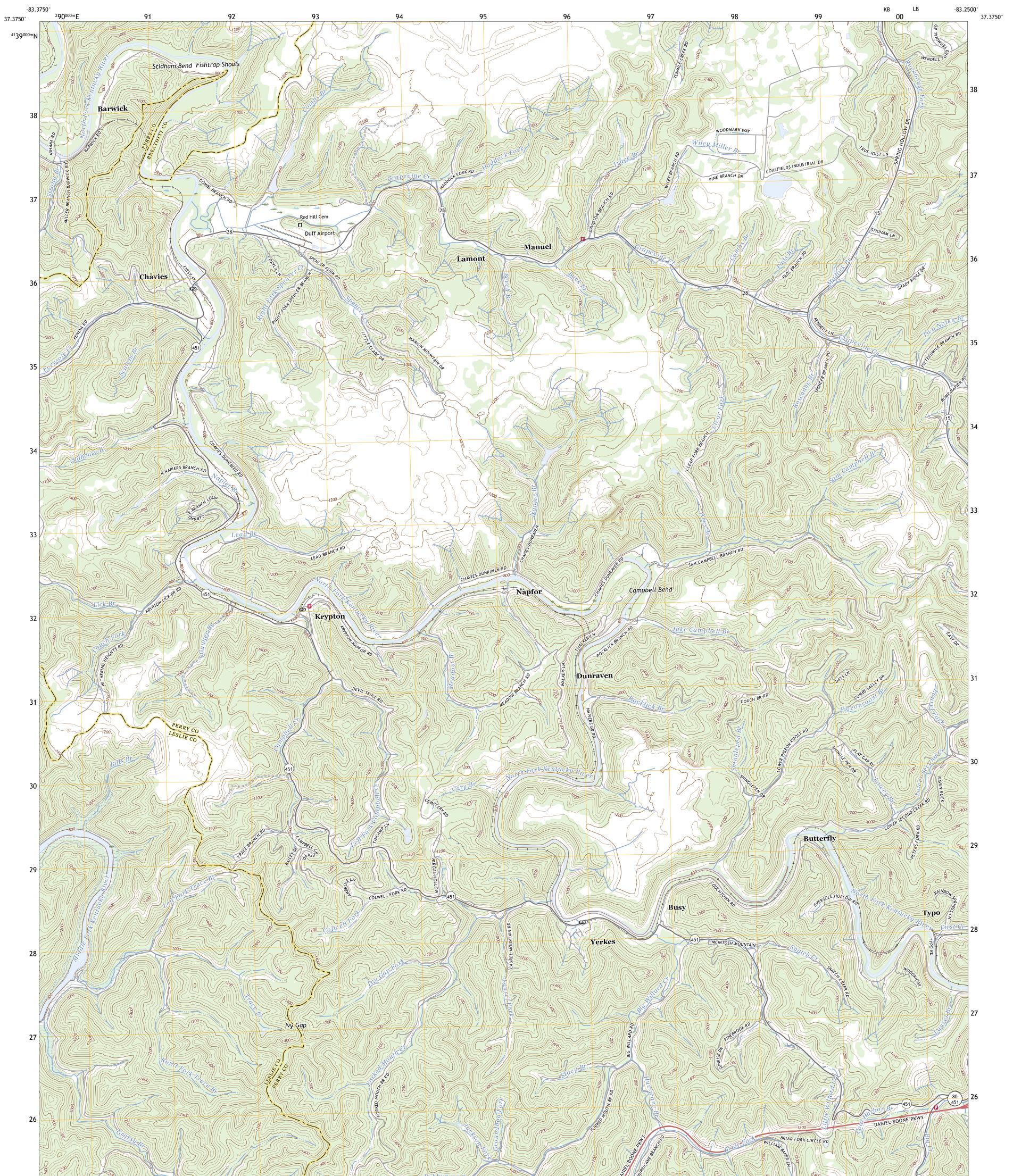
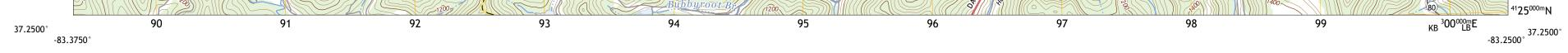


## U.S. DEPARTMENT OF THE INTERIOR U.S. GEOLOGICAL SURVEY



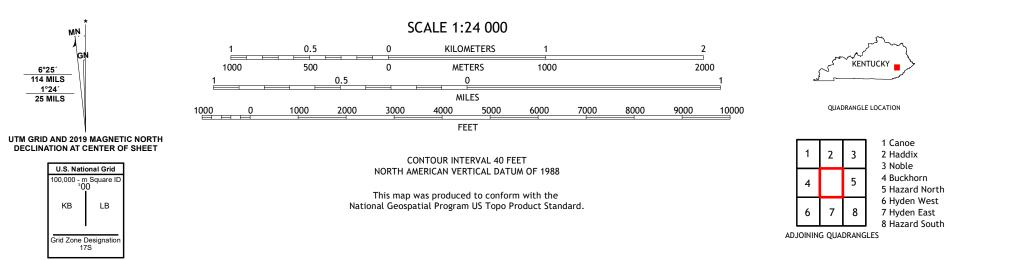
KRYPTON QUADRANGLE KENTUCKY 7.5-MINUTE SERIES





**Produced by the United States Geological Survey** North American Datum of 1983 (NAD83) World Geodetic System of 1984 (WGS84). Projection and 1 000-meter grid:Universal Transverse Mercator, Zone 175 This map is not a legal document. Boundaries may be generalized for this map scale. Private lands within government reservations may not be shown. Obtain permission before entering private lands.

Imagery.......NAIP, June 2020 - June 2020<br/>Roads......GNIS, 1979 - 2022<br/>Hydrography......GNIS, 1979 - 2022<br/>Contours.....National Hydrography Dataset, 1999 - 2022<br/>Contours.....National Elevation Dataset, 2002 - 2017<br/>Boundaries.....Multiple sources; see metadata file 2019 - 2021<br/>Wetlands.....FWS National Wetlands Inventory 1983 - 1985



 Expressway
 Local Connector

 Secondary Hwy
 Local Road

 Ramp
 4WD

 Interstate Route
 US Route

