


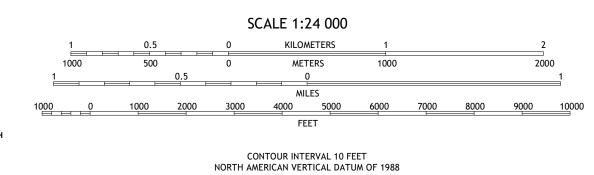
Produced by the United States Geological Survey

-85.5000°

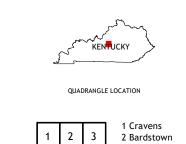


FG

Grid Zone Designation



This map was produced to conform with the National Geospatial Program US Topo Product Standard.



ADJOINING QUADRANGLES

4 New Haven 5 Saint Catharine

6 Howardstown 7 Raywick

8 Lebanon West

